#### 8. Vertebrates

The fishes of the lake have not been studied, although there is a general account of the fisheries in the Northern Bahr el Ghazal (Stubbs 1949). The following birds were seen at the northern end of the lake in December 1976. Podiceps ruficollis, Phalacrocorax africanus, Anhinga rufa, Ardeola ralloides, Egretta intermedia, Ceryle rudis, Alcedo cristata. The black headed gull Larus ridibundus has spread down to this region during the last decade. Hippopotamus amphibius was seen in the lake.

## 9. Human activity: Negligible in this area.

## 5.3. LAKES KEILACK AND KUNDI by J. GREEN

#### Climate

Temperature has a diurnal range of about 17°C in July with maxima up to 33°C. In January the diurnal range is 10°C with maxima up to 36°C. Rainfall about 700-800 mm per year, with the wettest months being July and August. January is the driest month, often lacking rain. Winds in January prevail from NNE with an average speed of 14 km/h. In July winds are mainly from the South with average speed about 5 km/h.

## 5.3.a LAKE KEILACK

## 1. Geography and Morphology

<u>Location</u>: South Kordofan, Sudan. Lat. 10°50'N, Long. 29°17'E. See Fig. 5.1. Altitude c. 450 m. <u>Morphometry</u>: In the dry season the area of the lake is about  $5 \text{ km}^2$  with a depth of about 2 m, but in the wet season the area increases to over 30 km² and the maximum depth is about 4 m.

## 2. Physico-chemical characteristics of the water

Data based on a single visit in January 1976. Temperature °C: 23.0 (surface); 22.9 (1 m). Conductivity:  $550.10^{-6}$  S.cm<sup>-1</sup> (20°C). pH: 7.6-8.4. Transparency: Secchi disc 44 cm. Oxygen % saturation: 83 at 10 cm; 86 at 1 m.

## 3. Macrophytes

The dry season has a rich vegetation with <u>Ceratophyllum demersum</u>, <u>Najas pectinata</u> and <u>Nymphaea lotus</u> as the main species. There are smaller amounts of <u>Nymphaea coerulea</u> and a few small patches of a <u>Polygonum</u> species.

4. Phytoplankton: Has not been studied.

#### 5. Invertebrates

94 species recorded so far, including 14 species of rhizopoda and 20 species of Crustacea. The zooplankton is dominated by Thermocyclops spp., and Moina micrura is abundant. Tropodiaptomus processifer and Mesocyclops aspericornis are also present. Rotifers (17 species) are dominated by Brachionus caudatus, with Filinia longiseta as an important sub-dominant. Branchiodrilus hortensis (Oligochaeta) and Biomphalaria sudanica are present. Linnavuori (1971) has recorded 19 species of aquatic Hemiptera from the lake. The larva of Culex decens was abundant in the lake in January 1976. Lewis (1945, 1947, 1956a & b) has recorded six other species of mosquitos from the lake.

#### 6. Fish

Clarias lazera, Tilapia zilli and Schilbe mystus have been recorded.

#### 7. Birds

19 species of waterbirds were seen in January 1976. The numbers were generally much lower than those at Lake Kundi. The same six species of Ardeidae were present, but the Anatidae and Scolopacidae were poorly represented. Fish eagles Haliaetus vocifer were present.

## 8. Human activities

Lake Keilack is an important watering place for the cattle of nomads ranging from as far as away as Nigeria. Some fishing occurs, and some small rafts made from three bundles of Ambatch Aeschynomene elaphroxylon were seen propelled like a punt, using a long pole.

## 5.3.b LAKE KUNDI

## 1. Geography and Morphology

<u>Location</u>: Southern Darfur, Sudan. Lat 10°26'N, Long 25°10'E. Altitude c. 450 m (Fig.5.1).

<u>Morphometry</u>: The drainage around the lake is not properly mapped, but it is known that it receives some water from Wadi Ibra in the wet season; it may also receive some water from other wadis originating on Jebel Marra. The maximum extent of the lake in the wet season is uncertain, but its area probably reaches about 12 km<sup>2</sup>. In the dry season it is much smaller, about 2 or 3 km<sup>2</sup>. In January 1976 the maximum depth was about 2 m.

## 2. Physico-chemical characteristics of water

Data based on a single visit in January 1976. Temperature °C: 19.5 (surface). Conductivity:  $110.10^{-6}~\rm S.cm^{-1}20$  °C. pH: 7.0. Transparency: Secchi disc, 40 cm. Oxygen % saturation: 44 at 10 cm; 22 at 1 m.

- Macrophytes: In the dry season the reduced lake has a rich vegetation dominated by <u>Ceratophyllum</u> and <u>Nymphaea lotus</u>.
- 4. Phytoplankton: Has not been studied.

#### 5. Invertebrates

100 species recorded so far, including 18 species of rhizopods and 21 species of crustaceans. The zooplankton has a typical African assemblage, with Moina micrura as a dominant form. Copepods include Tropodiaptomus processifer, Mesocyclops aspericornis, and two species of Thermocyclops. Rotifers (31 spp) include Keratella tropica (dominant), three species of Brachionus, Asplanchna brightwelli and Polyarthra dolichoptera. The oligochaetes include Branchiodrilus hortensis, whilst two gastropods, Biomphalaria sudanica and Bulinus forskali are also present. The Coleoptera include Yola senegalensis and Cybister alluaudi. The larva of Culex decens was abundant in the lake in January 1976.

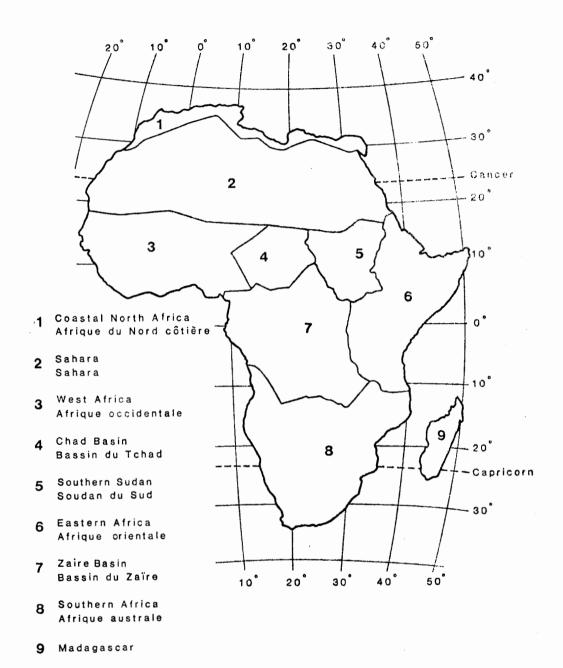
6. Fish: Clarias lazera and Tilapia zilli have been recorded.

#### 7. Birds

Lake Kundi is an important wintering ground for waterbirds (28 species). Anatids were abundant in January 1976, including spur-winged goose <u>Plectopterus gambensis</u>, pygmy goose <u>Nettapus auritus</u> and knob-billed duck <u>Sarkidiornis melanotos</u>. Six species of Ardeidae (herons and egrets) were present, five Scolopacidae (sandpipers etc) and four Ciconiidae (storks, including about 100 yellow billed stork <u>Mycteria ibis</u>. Fish eagles <u>Haliaetus vocifer</u> were present.

#### 8. Human activities


The population is generally sparse, but nomadic cattle herders pass through the area. There is also some shooting of waterbirds by men from nearby villages.



Regions of Africa treated in this Directory Régions d'Afrique traitées dans le présent répertoire




DIRECTORY REPERTOIRE



African wetlands and shallow water bodies

Zones humides et lacs peu profonds d'Afrique

M. J. BURGIS J. J. SYMOENS



## African wetlands and shallow water bodies

# Zones humides et lacs peu profonds d'Afrique

DIRECTORY REPERTOIRE

Edited by / Publié par les soins de M. J. BURGIS J. J. SYMOENS This work was completed with financial assistance of: Ce travail a pu être réalisé grâce au support financier de:

Council for Scientific and Industrial Research (South Africa)
Fonds de la Recherche Fondamentale Collective (Belgique)
Ministère de l'Environnement (France)
Royal Society (Great Britain)
1UCN and WWF



Funds and facilities for the preparation of camera ready text were made available by IUCN and WWF

L'UICN et le WWF ont procuré les fonds et les facilités pour la préparation des manuscrits définitifs

L'ORSTOM en a assuré la publication

La loi du 11 mars 1957 n'autorisant, aux termes des alinéas 2 et 3 de l'article 41, d'une part, que les « copies ou reproductions strictement réservées à l'usage privé du copiste et non destinées à une utilisation collective » et, d'autre part, que les analyses et les courtes citations dans un but d'exemple et d'illustration, « toute représentation ou reproduction intégrale, ou partielle, faite sans le consentement de l'auteur ou de ses ayants droit ou ayants cause, est illicite » (alinéa 1er de l'article 40).

Cette représentation ou reproduction, par quelque procédé que ce soit, constituerait doncune contrefaçon sanctionnée par les articles 425 et suivants du Code Pénal.

ISSN: 0371-6023

ISBN: 2-7099-0881-6 (Edition complète)

ISBN: 2-7099-0882-4