Data Paper

# The PPEAO experimental fishing dataset: Fish from West African estuaries, lagoons and reservoirs

Monique Simier<sup>‡</sup>, Jean-Marc Ecoutin<sup>§</sup>, Luis Tito de Morais<sup>§</sup>

# MARBEC, Univ Montpellier, CNRS, Ifremer, IRD, Sète, France § LEMAR, IRD, Univ BREST, CNRS, Ifremer, Plouzané, France

Corresponding author: Monique Simier (<u>monique.simier@ird.fr</u>)

Academic editor: Felipe Ottoni

Received: 05 Nov 2018 | Accepted: 31 Jan 2019 | Published: 14 Feb 2019

Citation: Simier M, Ecoutin J, Tito de Morais L (2019) The PPEAO experimental fishing dataset: Fish from West African estuaries, lagoons and reservoirs. Biodiversity Data Journal 7: e31374. https://doi.org/10.3897/BDJ.7.e31374

# Abstract

## Background

This paper describes a dataset of fish, crustacean and mollusc occurrences extracted from the "Experimental Fishing" section of the IRD's PPEAO information system. PPEAO stands for "Fish communities and artisanal fisheries of West African estuarine, lagoon and freshwater ecosystems". This database contains information collected using two different methods: experimental fishing and surveys of the artisanal fisheries that exploit these ecosystems. The database is accessible at <a href="http://ppeao.ird.fr">http://ppeao.ird.fr</a>.

## New information

The current dataset is available on GBIF.org at <u>10.15468/ra4voa</u>. It comprises the occurrences of 314 fish, crustacean and mollusc taxa collected in experimental sampling surveys of different aquatic ecosystems in West Africa between 1979 and 2013. Different types of fishing gear were used including purse seines, gill nets and fyke nets. The taxa were identified by IRD scientists or by scientific partners well trained in systematics. Most taxa were identified at species level (97% of cases). This dataset is the result of 213 fishing

© Simier M et al. This is an open access article distributed under the terms of the Creative Commons Attribution License (CC BY 4.0), which permits unrestricted use, distribution, and reproduction in any medium, provided the original author and source are credited.



surveys, 5,362 fishing hauls and 31,709 occurrences (28,428 of fish taxa and 3,281 of crustaceans and molluscs). The number of individuals per species and per haul is included and 80% of occurrences are geolocated.

# Keywords

Coastal area, Crustacean, Estuary, Experimental fishing, Fish, Lagoon, Mollusc, Reservoir lake, Tropical area, West Africa

# Introduction

## General context

More than 12 million people work in fisheries in Africa, including more than 2.3 million women. Fish represents, on average, 22% of the protein intake in sub-Saharan Africa; in some countries, this level exceeds 50%. For example, the food security of the Senegalese population depends largely on fish resources: nearly 70% of the animal protein consumed is derived from the sea. Senegal is the second largest fish-producing country in West Africa and now exceeds 500,000 tonnes extracted per year. Estuarine and lagoon fish assemblages are of great importance for fisheries in West Africa, both being directly exploited by local fishermen and constituting nursery areas for many marine species targeted by coastal fisheries.

Knowledge and monitoring of biodiversity is therefore an important issue in West Africa, both in terms of knowledge of aquatic environments and the assessment of aquatic resources for sustainable use. The ecosystem approach to fisheries advocated by FAO particularly requires this type of information. The dataset presented here is of special importance in this context because it combines both old data (the taxonomy of which have been reviewed in the light of current knowledge) and recent data, thus allowing an approach to the temporal evolution of biodiversity. This database is the largest experimental fisheries catch database for West Africa and covers both a large temporal range (more than three decades) and a large spatial range in West Africa (12 ecosystems in seven countries). It comprises fish occurrences mainly from estuarine and lagoon ecosystems (Ebrié lagoon, Sine Saloum estuary including Bamboung MPA, Fatala estuary, Rio Grande de Buba, Gambia estuary), but also from coastal ecosystems (Bijagos archipelago including Urok Island MPA, Banc d'Arguin National Park and Dangara inlet) and also two reservoir lakes (Manantali and Selingue).

After having developed the PPEAO information system, we then felt it was important to provide it with greater visibility and accessibility for the international scientific community. GBIF.org is probably the major global portal for the provision of this type of data, which justifies the choice made here to use it.

## The PPEAO information system

Starting in the early 1960s, the French «Office de la Recherche Scientifique et Technique Outre-Mer» (ORSTOM), which in 1998 became the «Institut de Recherche pour le Développement» (IRD), studied West African aquatic ecosystems. These studies included sampling of aquatic communities by scientists and surveys of artisanal fisheries that exploit the ecosystems. Several research programmes focused on various estuarine, lagoon, coastal and lake ecosystems in West Africa involving the same scientific team succeeded one another between 1979 and 2013. From 2001 onwards, the IRD research programme "Adaptative responses of fish populations and assemblages to the environmental pressures" ("Réponses Adaptatives des populations et des peuplements de Poissons aux pressions de l'environnement", French acronym RAP) funded the development of two MS-Access databases and of the software needed for their management and for user consultation: "Pechart" for the artisanal fisheries database (Ndiave et al. 2003a) and "Pechexp" for the experimental fishing database (Ndiaye et al. 2003b). In these two databases, historical data (1980-2000) was gathered in a homogeneous format along with new data collected in the RAP research programme between 2001 and 2008. Then, in 2006, to make the data available to a wider scientific community, the two databases were merged into one PostgreSQL database, which is located on an IRD server. The development of this database, called PPEAO for "Peuplements de poissons et Pêche artisanale des Ecosystèmes estuariens, lagunaires et continentaux d'Afrique de l'Ouest" and of its management and consultation software, were funded by IRD, through the support project "Soutien aux Projets Informatiques dans les équipes Scientifiques" (SPIRALES – Ecoutin et al. 2007). PPEAO software can be accessed at http://ppeao.ird.fr.

## The dataset available on GBIF.org

A first dataset gathering all the species occurrences observed by experimental fishing was extracted from PPEAO and put online on GBIF.org. It is available at <u>10.15468/ra4voa</u>. The present datapaper describes this dataset, which corresponds to 213 fishing surveys, 5,362 fishing hauls and 31,709 occurrences (28,428 of fish taxa and 3,281 of crustaceans and molluscs). The number of individuals per species and per haul is available and 80% of occurrences are geolocated. In the following section, we provide a general description of the dataset, after which we give a more detailed description of each ecosystem with their respective sampling protocols.

## General description

**Purpose:** This dataset covers several aquatic ecosystems in West Africa (estuaries, lagoons and reservoirs – Fig. 1): "historical" data collected since 1979, data sampled by the IRD RAP research unit between 2000 and 2008 and recent data, i.e. up to 2013 (Table 1). The taxa are mainly fish and a few crustaceans and molluscs.

#### Table 1.

Ecosystems represented in the PPEAO experimental fishing dataset (in chronological order), including the country, the number of surveys, the number of hauls, the sampling period and the geographical coordinates.

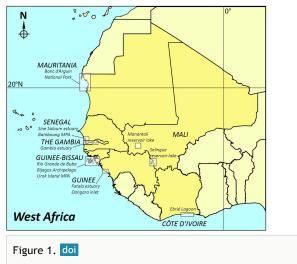
Ecosystem	Country	Surveys Number	Number of hauls	Start of sampling	End of sampling	Latitude range (North)	Longitude range (West)
Ebrié lagoon	Côte d'Ivoire	73	543	Dec 17,1979	Aug 31, 1982	5.2° – 5.45°	3.7° – 4.8°
Sine Saloum estuary	Sénégal	63	1416	Apr 20,1990	Oct 26, 2007	13.6° – 15.8°	15.8° – 16.8°
Fatala estuary	Guinea	13	1164	Jan 22, 1993	Mar 22, 1994	10° – 10.3°	14° – 14.25°
Dangara inlet	Guinea	7	65	Jan 29 1993	Jan 24, 1994		
Bijagos Archipelago	Guinea- Bissau	1	43	Mar 23, 1993	Apr 1, 1993	10.9° – 11°6	15.6° – 16.5°
Rio Grande de Buba	Guinea- Bissau	1	26	Apr 3, 1993	Apr 7, 1993	11.4° – 11.7°	15° – 15.5°
Gambia estuary	Gambia	13	562	Nov 24, 2000	Nov 24, 2003	13.2° – 13.7°	15° – 16.6°
Selingue reservoir lake	Mali	3	371	Jun 10, 2002	Oct 15, 2003	11.2° – 11.6°	8° - 8.4°
Manantali reservoir lake	Mali	3	276	Jun 19 2002	Oct 6, 2003	12.9° – 13.3°	10.2° – 10.4°
Bamboung MPA	Senegal	30	432	Mar 11, 2003	Oct 16, 2012	13.75° – 13.84°	16.5° – 16.56
Banc d'Arguin National Park	Mauritania	3	86	May 7, 2008	May 28, 2010	19.4° – 20.8°	16° – 16.8°
Urok Island MPA	Guinea- Bissau	3	378	Nov 1, 2011	May 24, 2013	11.4° – 11.6°	15.9° – 16.1°

# **Project description**

**Title:** The project PPEAO "Fish communities and artisanal fisheries of West African estuarine, lagoon and freshwater ecosystems" was started in 2006 by the former IRD research unit "Adaptative responses of fish populations to the environmental pressures" ("*Réponses Adaptatives des populations de poissons aux pressions de l'environnement*", French acronym RAP).

**Personnel: Main team (in alphabetical order)**: Jean-Jacques Albaret (sample collection, sample identification), Jean-Marc Ecoutin (sample collection, data management), Raymond Laë (project coordinator), Jean Raffray (sample collection, sample identification), Oumar

Sadio (sample collection, sample identification), Monique Simier (data management), Luis Tito de Morais (sample collection, sample identification), Guy Vidy (sample collection, sample identification).



Map of West Africa showing the location of the study areas (boxes).

**Other collectors**: Eric Baran (Guinea), Famara Darboe (Gambia), Itaf Deme-Gningue (Senegal), Papa Samba Diouf (Senegal)

## Study area description: General spatial coverage: West Africa (Fig. 1)

Coordinates: 4°N and 21°N Latitude; 18°W and 2°W Longitude

**Design description:** The sampling surveys completed and embedded in the PPEAO database had different scientific objectives, for example, describing the fish community of an aquatic ecosystem and its space-time variability, searching for particular species, comparing and calibrating biological indicators, testing new sampling devices, demonstrating fishing techniques or carrying out evaluations. In the first case, a sampling protocol was defined, with particular fishing gear and sites that were regularly sampled during each survey.

Funding: IRD, Institut de Recherche pour le Développement, France

# Sampling methods

**Study extent:** This dataset covers several aquatic ecosystems in West Africa (estuaries, lagoons and reservoirs – Fig. 1): "historical" data collected since 1979, data sampled by the IRD RAP research unit between 2000 and 2008 and recent data, i.e. up to 2013 (Table 1). The taxa are mainly fish and a few crustaceans and molluscs.

Sampling description: Methods: The sampling unit was the fish haul defined by: a site (station), a date (survey), the fishing gear used. After each fishing haul, all the individuals captured (fish, crustaceans, molluscs) were identified, if possible at the species level. All the individuals captured in the same haul and belonging to the same species were counted.

**Sampling**: Each geographical entity studied was considered as an ecosystem. In each ecosystem, a number of sampling sites was defined. Data collection consisted of several fishing surveys using one or several fishing gears. The most frequently used fishing gear (58% of occurrences) was a purse seine. It was 250 m long, 18 m deep with a 14 mm mesh size. The purse seine was used blindly, without searching for fish in the defined sampling sites. Other types of fishing gear were used: fyke nets (22.6% of occurrences) to sample juvenile fish, gill nets (12%) in Guinea (in addition to purse seine), Mali and the Urok islands MPA, trawl (5.7%) in the deepest area of the Ebrié lagoon and beach seines (1.6%) in the Sine Saloum and the Bijagos.

**Quality control:** Each sampling survey was supervised by a scientist trained in systematics. Amongst them were IRD senior scientists who contributed to reference papers or books about West African fish species (*e.g. Albaret 2003, Albaret 2017, Albaret and Desfossez 1988, Polidoro et al. 2017, Polidoro et al. 2016*). Oumar Sadio, the junior scientist who identified fish species for all the recent surveys, was trained in fish identification during three months in the Royal Museum for Central Africa in Tervuren (Belgium). This enabled precise identification of the collected taxa. Most taxa were identified at species level (97% of cases).

# Geographic coverage

Description: West Africa (Fig. 1)

Coordinates: 4°N and 21°N Latitude; 18°W and 2°W Longitude.

## Taxonomic coverage

**Description:** The main aim of samplings for this dataset was to describe the fish communities. Consequently, fish account for the majority of observed taxa (278 out of 314), but some crustaceans, molluscs and cnidarians were also observed (18, 17 and 1 individual, respectively). Amongst the 278 fish taxa, 261 were identified at the species level, representing 98.6% of the occurrences, 14 at the genus level (0.8% of the occurrences) and 3 at the family level (0.6% of the occurrences). Fish taxonomy is given according to the Catalog of Fishes Online Database (Fricke et al. 2018), the authoritative reference for taxonomic fish names. Table 2 lists the fish taxa ordered by family with the total number of individuals collected per country.

## Table 2.

List of the fish taxa collected in the PPEAO experimental fishing dataset, ordered by family, with their abundance per country (total number of individuals).

Family	Taxon	Côte d'Ivoire	Guinea	Guinea Bissau	Gambia	Senegal	Mauritania	Mali
Acanthuridae	Acanthurus monroviae Steindachner, 1876	24		19		11		
Albulidae	<i>Albula vulpes</i> (Linnaeus, 1758)	2		58		14		
Alestidae	Alestes baremoze (Joannis, 1835)				15			8
Alestidae	<i>Alestes dentex</i> (Linnaeus, 1758)				2			
Alestidae	Brycinus leuciscus (Günther, 1867)							451
Alestidae	<i>Brycinus macrolepidotus</i> Valenciennes, 1850	27	23					36
Alestidae	<i>Brycinus nurse</i> (Rüppell, 1832)	3			8			251
Alestidae	Bryconalestes longipinnis (Günther, 1864)	47	6					
Alestidae	Hydrocynus brevis Günther, 1864				1			1
Alestidae	Hydrocynus forskahlii (Cuvier, 1819)		27					992
Antennariidae	Antennarius pardalis (Valenciennes, 1837)			6		26		
Antennariidae	Antennarius striatus (Shaw, 1794)	139						
Apogonidae	Apogon imberbis (Linnaeus, 1758)	31						
Ariidae	<i>Carlarius heudelotii</i> (Valenciennes, 1840)		157		58	12	73	
Ariidae	Carlarius latiscutatus (Günther, 1864)	17	69	223	498	2,305	2	

Family	Taxon	Côte d'Ivoire	Guinea	Guinea Bissau	Gambia	Senegal	Mauritania	Mali
Ariidae	<i>Carlarius parkii</i> (Günther, 1864)		15	83	121	946	246	
Atherinidae	Atherina sp.					863		
Bagridae	<i>Auchenoglanis</i> <i>occidentalis</i> (Valenciennes, 1840)							1
Bagridae	<i>Bagrus bajad</i> (Forsskål, 1775)							3
Bagridae	<i>Bagrus docmak</i> (Forsskål, 1775)							1
Batrachoididae	Batrachoides liberiensis (Steindachner, 1867)		4	1	12	293		
Batrachoididae	Halobatrachus didactylus (Bloch & Schneider, 1801)						7	
Belonidae	<i>Ablennes hians</i> (Valenciennes, 1846)			9		2	2	
Belonidae	Belonidae gen. sp.						5	
Belonidae	<i>Strongylura senegalensis</i> (Valenciennes, 1846)	67	2		129	257	5	
Belonidae	<i>Tylosurus acus</i> (Lacepède, 1803)			2	1	5	7	
Belonidae	<i>Tylosurus crocodilus</i> (Péron & Lesueur, 1821)		1			47		
Blenniidae	<i>Blennius</i> sp.					3		
Blenniidae	<i>Hypleurochilus langi</i> (Fowler, 1923)					4		
Blenniidae	<i>Parablennius goreensis</i> (Valenciennes, 1836)	1						
Bothidae	<i>Arnoglossus imperialis</i> (Rafinesque, 1810)			1				
Carangidae	<i>Alectis alexandrina</i> (Geoffroy Saint-Hilaire, 1817)	10				38	13	

Family	Taxon	Côte d'Ivoire	Guinea	Guinea Bissau	Gambia	Senegal	Mauritania	Mali
Carangidae	<i>Campogramma glaycos</i> (Lacepède, 1801)						14	
Carangidae	Caranx sp.					2		
Carangidae	<i>Caranx crysos</i> (Mitchill, 1815)					1		
Carangidae	<i>Caranx hippos</i> (Linnaeus, 1766)	1,112	71	24	19	87		
Carangidae	<i>Caranx rhonchus</i> Geoffroy Saint-Hilaire, 1817	26				38	73	
Carangidae	<i>Caranx senegallus</i> Cuvier, 1833	2,617	220	8	79	92		
Carangidae	<i>Chloroscombrus</i> <i>chrysurus</i> (Linnaeus, 1766)	14,147	3,793	2,729	170	16,098	3,419	
Carangidae	Hemicaranx bicolor (Günther, 1860)	1	11		41	15		
Carangidae	<i>Lichia amia</i> (Linnaeus, 1758)	4	2	2	1	27	1	
Carangidae	<i>Selene dorsalis</i> (Gill, 1863)	1,698	4	1		15	2	
Carangidae	<i>Trachinotus ovatus</i> (Linnaeus, 1758)	97				2		
Carangidae	<i>Trachinotus teraia</i> Cuvier, 1832	399	40	1	23	143		
Carangidae	<i>Trachurus trecae</i> Cadenat, 1950					87	34	
Carcharhinidae	<i>Carcharhinus leucas</i> (Valenciennes, 1839)					2		
Carcharhinidae	<i>Carcharhinus limbatus</i> (Valenciennes, 1839)			2				
Carcharhinidae	Rhizoprionodon acutus (Rüppell, 1837)		2	38			6	
Chaetodontidae	Chaetodon hoefleri Steindachner, 1881					4	1	

Family	Taxon	Côte d'Ivoire	Guinea	Guinea Bissau	Gambia	Senegal	Mauritania	Mali
Cichlidae	Chromidotilapia guentheri (Sauvage, 1882)	1				1		4
Cichlidae	<i>Coptodon zillii</i> (Gervais, 1848)							39
Cichlidae	Coptodon guineensis (Günther, 1862)	2,013	10	5	117	1,127		
Cichlidae	Hemichromis bimaculatus Gill, 1862							101
Cichlidae	Hemichromis fasciatus Peters, 1857	525	15	1	262	1,357		130
Cichlidae	Pelmatolapia mariae (Boulenger, 1899)	51						
Cichlidae	Sarotherodon galilaeus (Linnaeus, 1758)				3			86
Cichlidae	Sarotherodon melanotheron Rüppell, 1852	1,692			474	35,343		
Cichlidae	<i>Tilapia brevimanus</i> Boulenger, 1911		2					
Cichlidae	Tylochromis intermedius (Boulenger, 1916)		44					
Cichlidae	Tylochromis jentinki (Steindachner, 1894)	1,142			4			
Cichlidae	Tylochromis leonensis Stiassny, 1989		2					
Citharinidae	<i>Citharinus citharus</i> (Geoffroy Saint-Hilaire, 1809)				1			1
Clariidae	<i>Clarias anguillaris</i> (Linnaeus, 1758)				2			3
Clariidae	Heterobranchus bidorsalis Geoffroy Saint- Hilaire, 1809				3			
Clariidae	Heterobranchus isopterus Bleeker, 1863	2						

Family	Taxon	Côte d'Ivoire	Guinea	Guinea Bissau	Gambia	Senegal	Mauritania	Mali
Claroteidae	Chrysichthys sp.							5
Claroteidae	Chrysichthys auratus (Geoffroy Saint-Hilaire, 1809)	2,992						265
Claroteidae	Chrysichthys johnelsi Daget, 1959		90		52			
Claroteidae	Chrysichthys maurus (Valenciennes, 1840)	12,004	27		815			
Claroteidae	Chrysichthys nigrodigitatus (Lacepède, 1803)	8,197	21		151			36
Clupeidae	<i>Ethmalosa fimbriata</i> (Bowdich, 1825)	350,416	3,164	95	13,179	147,618	838	
Clupeidae	<i>Pellonula leonensis</i> Boulenger, 1916	1,774	1,962		889	2,909		16
Clupeidae	Sardina pilchardus (Walbaum, 1792)						2	
Clupeidae	<i>Sardinella aurita</i> Valenciennes, 1847	57				154	2,220	
Clupeidae	Sardinella maderensis (Lowe, 1838)	35,490	3,907	417	3,829	179,803	4,867	
Congridae	Uroconger lepturus (Richardson, 1845)	2						
Cynoglossidae	<i>Cynoglossus</i> sp.						3	
Cynoglossidae	<i>Cynoglossus monodi</i> Chabanaud, 1949		5			3	1	
Cynoglossidae	<i>Cynoglossus</i> senegalensis (Kaup, 1858)	751	309	12	230	278		
Cyprinidae	Enteromius macrops (Boulenger, 1911)							293
Cyprinidae	Labeo coubie Rüppell, 1832							92
Cyprinidae	<i>Labeo parvus</i> Boulenger, 1902							7

Family	Taxon	Côte d'Ivoire	Guinea	Guinea Bissau	Gambia	Senegal	Mauritania	Mali
Cyprinidae	<i>Labeo senegalensis</i> Valenciennes, 1842							71
Dactylopteridae	<i>Dactylopterus volitans</i> (Linnaeus, 1758)	1						
Danionidae	Raiamas senegalensis (Steindachner, 1870)							41
Dasyatidae	<i>Fontitrygon margarita</i> (Günther, 1870)		17	16	11	116		
Dasyatidae	Fontitrygon margaritella (Compagno & Roberts, 1984)	18		45	5	172		
Dasyatidae	<i>Fontitrygon ukpam</i> (Smith, 1863)				2			
Diodontidae	<i>Chilomycterus reticulatus</i> (Linnaeus, 1758)						1	
Diodontidae	<i>Chilomycterus spinosus</i> (Linnaeus, 1758)						7	
Diodontidae	<i>Diodon holocanthus</i> Linnaeus, 1758	1						
Distichodontidae	Distichodus brevipinnis Günther, 1864							45
Distichodontidae	Distichodus rostratus Günther, 1864							19
Drepaneidae	<i>Drepane africana</i> Osório, 1892	9	333	57	30	150		
Echeneidae	<i>Echeneis naucrates</i> Linnaeus, 1758	1	10	7		7	4	
Echeneidae	<i>Remora remora</i> (Linnaeus, 1758)					2		
Eleotridae	Bostrychus africanus (Steindachner, 1879)				38	14		
Eleotridae	Butis koilomatodon (Bleeker, 1849)				2	5		
Eleotridae	Dormitator lebretonis (Steindachner, 1870)				33			

Family	Taxon	Côte d'Ivoire	Guinea	Guinea Bissau	Gambia	Senegal	Mauritania	Mali
Eleotridae	<i>Eleotris</i> sp.	1						
Eleotridae	Eleotris daganensis Steindachner, 1870	2						
Eleotridae	<i>Eleotris senegalensis</i> Steindachner, 1870	32	2					
Eleotridae	<i>Eleotris vittata</i> Duméril, 1861	33						
Elopidae	<i>Elops lacerta</i> Valenciennes, 1847	7,772	132	23	176	926		
Elopidae	<i>Elops senegalensis</i> Regan, 1909					93		
Engraulidae	<i>Engraulis encrasicolus</i> (Linnaeus, 1758)					2		
Ephippidae	<i>Chaetodipterus lippei</i> Steindachner, 1895		4	46	7	94		
Ephippidae	<i>Ephippus goreensis</i> Cuvier, 1831			7		19		
Exocoetidae	<i>Fodiator acutus</i> (Valenciennes, 1847)	42	5	1		73	4	
Fistulariidae	<i>Fistularia petimba</i> Lacepède, 1803	1						
Fistulariidae	<i>Fistularia tabacaria</i> Linnaeus, 1758					1	1	
Gerreidae	<i>Eucinostomus melanopterus</i> (Bleeker, 1863)	4,270	324	955	544	22,142	8	
Gerreidae	Gerres sp.					20		
Gerreidae	<i>Gerres nigri</i> Günther, 1859	10,646	1	307	216	16,088		
Glaucostegidae	<i>Glaucostegus cemiculus</i> (Geoffroy Saint-Hilaire, 1817)			1		30	1	
Gobiidae	<i>Awaous lateristriga</i> (Duméril, 1861)	2				1		

Family	Taxon	Côte d'Ivoire	Guinea	Guinea Bissau	Gambia	Senegal	Mauritania	Mali
Gobiidae	Bathygobius soporator (Valenciennes, 1837)	2						
Gobiidae	<i>Gobiidae</i> gen. sp.					482		
Gobiidae	Gobioides sagitta (Günther, 1862)	8	3					
Gobiidae	Gobionellus occidentalis (Boulenger, 1909)	311			4	10		
Gobiidae	Nematogobius maindroni (Sauvage, 1880)				1			
Gobiidae	Periophthalmus barbarus (Linnaeus, 1766)		6		2	32		
Gobiidae	Porogobius schlegelii (Günther, 1861)	543	4	2	255	116		
Gobiidae	Yongeichthys thomasi (Boulenger, 1916)		12			1		
Gymnuridae	<i>Gymnura altavela</i> (Linnaeus, 1758)					2	3	
Gymnuridae	<i>Gymnura micrura</i> (Bloch & Schneider, 1801)		5	1	3	8		
Haemulidae	Brachydeuterus auritus (Valenciennes, 1832)	3,542	1,876		18	13,344		
Haemulidae	Parakuhlia macrophthalmus (Osório, 1893)					3		
Haemulidae	Plectorhinchus macrolepis (Boulenger, 1899)	22	8	7	19	164		
Haemulidae	Plectorhinchus mediterraneus (Guichenot, 1850)						32	
Haemulidae	Pomadasys sp.		1					
Haemulidae	Pomadasys incisus (Bowdich, 1825)	176		10	2	775	243	
Haemulidae	Pomadasys jubelini (Cuvier, 1830)	7,620	268		44	1,759	3	

Family	Taxon	Côte d'Ivoire	Guinea	Guinea Bissau	Gambia	Senegal	Mauritania	Mali
Haemulidae	<i>Pomadasys perotaei</i> (Cuvier, 1830)		30	112	287	3,375		
Haemulidae	<i>Pomadasys rogerii</i> (Cuvier, 1830)	1				7	27	
Hemiramphidae	<i>Hemiramphus balao</i> Lesueur, 1821	17						
Hemiramphidae	Hemiramphus brasiliensis (Linnaeus, 1758)			1		102	16	
Hemiramphidae	Hyporhamphus picarti (Valenciennes, 1847)	24	2		3	11	3	
Hepsetidae	<i>Hepsetus odoe</i> (Bloch, 1794)	5			6			
Heterenchelyidae	Pythonichthys macrurus (Regan, 1912)	1						
Labridae	<i>Bodianus scrofa</i> (Valenciennes, 1839)						7	
Labridae	Symphodus bailloni (Valenciennes, 1839)						6	
Latidae	<i>Lates niloticus</i> (Linnaeus, 1758)		11					112
Lethrinidae	<i>Lethrinus atlanticus</i> Valenciennes, 1830	2		106				
Lobotidae	<i>Lobotes surinamensis</i> (Bloch, 1790)		8			1		
Lutjanidae	<i>Lutjanus dentatus</i> (Duméril, 1861)	3	10			3		
Lutjanidae	<i>Lutjanus goreensis</i> (Valenciennes, 1830)	38	3	1		122		
Mochokidae	<i>Synodontis</i> sp.							3
Mochokidae	<i>Synodontis bastiani</i> Daget, 1948	1						
Mochokidae	<i>Synodontis batensoda</i> Rüppell, 1832				629			
Mochokidae	<i>Synodontis filamentosus</i> Boulenger, 1901							7

Family	Taxon	Côte d'Ivoire	Guinea	Guinea Bissau	Gambia	Senegal	Mauritania	Mali
Mochokidae	Synodontis gambiensis (Günther, 1864)				2,001			
Mochokidae	<i>Synodontis membranaceus</i> (Geoffroy Saint-Hilaire, 1809)							7
Mochokidae	Synodontis ocellifer Boulenger, 1900							11
Mochokidae	Synodontis schall (Bloch & Schneider, 1801)	1						44
Mochokidae	<i>Synodontis sorex</i> Günther, 1864							29
Monacanthidae	Stephanolepis hispidus (Linnaeus, 1766)			2		15	457	
Monodactylidae	<i>Monodactylus sebae</i> (Cuvier, 1829)	1,201	140	2	1,111	3,222		
Mormyridae	<i>Campylomormyrus tamandua</i> (Günther, 1864)							1
Mormyridae	<i>Hippopotamyrus pictus</i> (Marcusen, 1864)							2
Mormyridae	<i>Hyperopisus bebe</i> (Lacepède, 1803)				6			7
Mormyridae	<i>Marcusenius furcidens</i> (Pellegrin, 1920)	1						
Mormyridae	<i>Marcusenius senegalensis</i> (Steindachner, 1870)							10
Mormyridae	<i>Marcusenius thomasi</i> (Boulenger, 1916)		2					
Mormyridae	<i>Marcusenius ussheri</i> (Günther, 1867)	28						
Mormyridae	<i>Mormyrops anguilloides</i> (Linnaeus, 1758)		1		3			4

Family	Taxon	Côte d'Ivoire	Guinea	Guinea Bissau	Gambia	Senegal	Mauritania	Mali
Mormyridae	<i>Mormyrus</i> <i>macrophthalmus</i> Günther, 1866							11
Mormyridae	<i>Mormyrus rume</i> Valenciennes, 1847							12
Mormyridae	Petrocephalus ansorgii Boulenger, 1903							8
Mormyridae	Petrocephalus bane (Lacepède, 1803)				36	3		
Mormyridae	Petrocephalus bovei (Valenciennes, 1847)	13						67
Mormyridae	<i>Petrocephalus soudanensis</i> Bigorne & Paugy, 1990							76
Mormyridae	Petrocephalus tenuicauda (Steindachner, 1894)		2					
Moronidae	Dicentrarchus punctatus (Bloch, 1792)					37	16	
Mugilidae	<i>Chelon bandialensis</i> (Diouf, 1991)				1			
Mugilidae	Chelon dumerili (Steindachner, 1870)		8	100	6	10,455	1	
Mugilidae	<i>Liza</i> sp.				1	227		
Mugilidae	Liza aurata (Risso, 1810)						1	
Mugilidae	<i>Mugil</i> sp.					53		
Mugilidae	<i>Mugil bananensis</i> (Pellegrin, 1927)		3	21	6	1,160		
Mugilidae	<i>Mugil cephalus</i> Linnaeus, 1758		10		2	1,912		
Mugilidae	<i>Mugil curema</i> Valenciennes, 1836	156	17	61	3	2,143		
Mugilidae	Neochelon falcipinnis (Valenciennes, 1836)	136	894	23	384	3,206		

Family	Taxon	Côte d'Ivoire	Guinea	Guinea Bissau	Gambia	Senegal	Mauritania	Mali
Mugilidae	Parachelon grandisquamis (Valenciennes, 1836)	715	879	11	2,086	2,367		
Mullidae	<i>Pseudupeneus prayensis</i> (Cuvier, 1829)	19				12	23	
Muraenidae	<i>Gymnothorax afer</i> Bloch, 1795	1						
Myliobatidae	<i>Aetomylaeus bovinus</i> (Geoffroy Saint-Hilaire, 1817)					2		
Myliobatidae	<i>Rhinoptera marginata</i> (Geoffroy Saint-Hilaire, 1817)					3	6	
Notopteridae	Papyrocranus afer (Günther, 1868)		9		2	5		
Ophichthidae	Pisodonophis semicinctus (Richardson, 1848)				3	42		
Paralichthyidae	Citharichthys stampflii (Steindachner, 1894)	10,659	112	17	56	150		
Paralichthyidae	<i>Syacium guineensis</i> (Bleeker, 1862)						1	
Platycephalidae	<i>Solitas gruveli</i> (Pellegrin, 1905)	1						
Polynemidae	<i>Galeoides decadactylus</i> (Bloch, 1795)	731	879	63	239	4,394	157	
Polynemidae	Pentanemus quinquarius (Linnaeus, 1758)	53	882		454	1		
Polynemidae	<i>Polydactylus quadrifilis</i> (Cuvier, 1829)	1,918	239		283	105		
Polypteridae	Polypterus endlicherii Heckel, 1847	5						
Polypteridae	<i>Polypterus senegalus</i> Cuvier, 1829				12			1

Family	Taxon	Côte d'Ivoire	Guinea	Guinea Bissau	Gambia	Senegal	Mauritania	Mali
Pomacentridae	<i>Chromis chromis</i> (Linnaeus, 1758)	1						
Pomatomidae	<i>Pomatomus saltatrix</i> (Linnaeus, 1766)						1	
Priacanthidae	<i>Priacanthus arenatus</i> Cuvier, 1829	2						
Pristigasteridae	<i>llisha africana</i> (Bloch, 1795)	253	15,753	152	6,946	34,719	3	
Procatopodidae	<i>Aplocheilichthys spilauchen</i> (Duméril, 1861)				93	1,698		
Psettodidae	<i>Psettodes belcheri</i> Bennett, 1831			27		29	20	
Rajidae	<i>Raja undulata</i> Lacepède, 1802						1	
Rhachycentridae	Rachycentron canadum (Linnaeus, 1766)			1				
Rhinobatidae	<i>Rhinobatos rhinobatos</i> (Linnaeus, 1758)			1			2	
Rhinopteridae	<i>Rhinoptera bonasus</i> (Mitchill, 1815)			1		2		
Scaridae	<i>Nicholsina usta</i> (Valenciennes, 1840)					3		
Scaridae	<i>Scarus hoefleri</i> (Steindachner, 1881)	1		1		2		
Scaridae	Sparisoma rubripinne (Valenciennes, 1840)						1	
Schilbeidae	Parailia pellucida (Boulenger, 1901)	2,293						74
Schilbeidae	Schilbe intermedius Rüppell, 1832	72			327			16
Schilbeidae	Schilbe mandibularis (Günther, 1867)	616						
Schilbeidae	Schilbe micropogon (Trewavas, 1943)		1					

Family	Taxon	Côte d'Ivoire	Guinea	Guinea Bissau	Gambia	Senegal	Mauritania	Mali
Schilbeidae	Schilbe mystus (Linnaeus, 1758)							552
Schilbeidae	Siluranodon auritus (Geoffroy Saint-Hilaire, 1809)							1
Sciaenidae	<i>Argyrosomus regius</i> (Asso y del Rio 1801)					33	9	
Sciaenidae	<i>Pseudotolithus elongatus</i> (Bowdich, 1825)	4,963	6,304	1	21,342	2,141		
Sciaenidae	<i>Pseudotolithus epipercus</i> (Bleeker, 1863)		35					
Sciaenidae	Pseudotolithus moorii (Günther, 1865)		40		2	4		
Sciaenidae	Pseudotolithus senegalensis (Valenciennes, 1833)	89	5		181	51	1	
Sciaenidae	Pseudotolithus senegallus (Cuvier, 1830)		171	22	191	432		
Sciaenidae	<i>Pseudotolithus typus</i> Bleeker, 1863	2	456	7	66	63		
Sciaenidae	<i>Pteroscion peli</i> (Bleeker, 1863)	323	16		83	93		
Sciaenidae	<i>Sciaena umbra</i> Linnaeus, 1758						3	
Sciaenidae	<i>Umbrina canariensis</i> Valenciennes, 1843			1			1	
Sciaenidae	<i>Umbrina ronchus</i> Valenciennes, 1843				1			
Scombridae	Orcynopsis unicolor (Geoffroy Saint-Hilaire, 1817)					9		
Scombridae	Scomberomorus tritor (Cuvier, 1832)	171	152	22		253	21	
Scorpaenidae	<i>Scorpaena angolensis</i> Norman, 1935	1						

Family	Taxon	Côte d'Ivoire	Guinea	Guinea Bissau	Gambia	Senegal	Mauritania	Mali
Scorpaenidae	<i>Scorpaena maderensis</i> Valenciennes, 1833					1		
Scorpaenidae	<i>Scorpaena scrofa</i> Linnaeus, 1758					10		
Scorpaenidae	Scorpaena stephanica Cadenat, 1943					1		
Serranidae	<i>Cephalopholis nigri</i> (Günther, 1859)	6						
Serranidae	<i>Epinephelus aeneus</i> (Geoffroy Saint-Hilaire, 1817)	663		4	1	207	6	
Serranidae	<i>Epinephelus marginatus</i> (Lowe, 1834)					1		
Serranidae	<i>Mycteroperca rubra</i> (Bloch, 1793)						2	
Serranidae	Serranus cabrilla (Linnaeus, 1758)					1	1	
Serranidae	Serranus scriba (Linnaeus, 1758)						9	
Soleidae	Dagetichthys cadenati (Chabanaud, 1948)		4	4	2	25		
Soleidae	Dagetichthys lusitanicus (de Brito Capello, 1868)	18				17	4	
Soleidae	<i>Dicologlossa cuneata</i> (Moreau, 1881)						1	
Soleidae	Pegusa triophthalma (Bleeker, 1863)	14		1		23	3	
Soleidae	<i>Solea</i> sp.					2		
Soleidae	<i>Solea senegalensis</i> Kaup, 1858						1	
Sparidae	<i>Boops boops</i> (Linnaeus, 1758)	1						
Sparidae	Dentex canariensis Steindachner, 1881	2					8	

Family	Taxon	Côte d'Ivoire	Guinea	Guinea Bissau	Gambia	Senegal	Mauritania	Mali
Sparidae	Diplodus bellottii (Steindachner, 1882)					93	4,788	
Sparidae	<i>Diplodus sargus</i> (Linnaeus, 1758)					2	109	
Sparidae	<i>Diplodus vulgaris</i> (Geoffroy Saint-Hilaire, 1817)					6		
Sparidae	Lithognathus mormyrus (Linnaeus, 1758)					3	7	
Sparidae	<i>Pagellus bellottii</i> Steindachner, 1882						55	
Sparidae	<i>Pagrus auriga</i> Valenciennes, 1843						2	
Sparidae	Pagrus caeruleostictus (Valenciennes, 1830)	102		11		1	103	
Sparidae	<i>Sparus aurata</i> Linnaeus, 1758						1	
Sparidae	<i>Spondyliosoma</i> <i>cantharus</i> (Linnaeus, 1758)						62	
Sphyraenidae	<i>Sphyraena afra</i> Peters, 1844	496	134	5	20	98		
Sphyraenidae	<i>Sphyraena guachancho</i> Cuvier, 1829			1	7	48		
Stromateidae	<i>Stromateus fiatola</i> Linnaeus, 1758	3				4	2	
Syngnathidae	Enneacampus kaupi (Bleeker, 1863)	3						
Syngnathidae	Hippocampus algiricus Kaup, 1856			1		12	2	
Syngnathidae	Syngnathidae gen. sp.					1		
Syngnathidae	Syngnathus pelagicus Linnaeus, 1758					1	1	
Synodontidae	<i>Saurida brasiliensis</i> Norman, 1935	9						

Family	Taxon	Côte d'Ivoire	Guinea	Guinea Bissau	Gambia	Senegal	Mauritania	Mali
Synodontidae	<i>Trachinocephalus myops</i> (Forster, 1801)					1		
Tetraodontidae	<i>Ephippion guttifer</i> (Bennett, 1831)	7	7	28	54	185	16	
Tetraodontidae	<i>Lagocephalus laevigatus</i> (Linnaeus, 1766)	57	11	1		28	1	
Tetraodontidae	<i>Sphoeroides spengleri</i> (Bloch, 1785)	4			1	66	93	
Tetraodontidae	Tetraodon sp.		9					
Tetraodontidae	<i>Tetraodon lineatus</i> Linnaeus, 1758							1
Torpedinidae	<i>Torpedo</i> sp.					2		
Torpedinidae	<i>Torpedo marmorata</i> Risso, 1810			1		4		
Torpedinidae	<i>Torpedo torpedo</i> (Linnaeus, 1758)						1	
Triakidae	<i>Mustelus mustelus</i> (Linnaeus, 1758)						2	
Trichiuridae	<i>Trichiurus lepturus</i> Linnaeus, 1758	513	383		27	138	3	
Triglidae	<i>Lepidotrigla cadmani</i> Regan, 1915	3						
Zeidae	<i>Zeus faber</i> Linnaeus, 1758		2					

Despite the high variability of the sampling effort in the different countries (from 3 surveys in Mauritania to 93 surveys in Senegal), the total number of families identified per country was stable, ranging from 40 to 60, except in Mali where only 14 families were observed (Table 3). The number of taxa was also low in Mali (50 taxa), whereas it ranged from 71 in Guinea-Bissau (5 surveys) to 141 in Senegal (93 surveys).

Table 3. Number of fish families and t	axa identified per country.					
Country	Country Surveys Families Taxa					
Côte d'Ivoire 73 60 113						

Country	Surveys	Families	Таха
Guinea	20	40	86
Guinea-Bissau	5	45	71
Gambia	13	40	92
Senegal	93	59	141
Mauritania	3	41	84
Mali	6	14	50

As mentioned above, fish assemblages were the main target of experimental fishing surveys. However, other groups (crustaceans, molluscs and cnidaria) were caught accidentally and, in some ecosystems, recorded in the database. Their taxonomy is given according to the World Register of Marine Species (WoRMS Editorial Board 2019). These 36 taxa are listed in Table 4. They account for a total of 3,821 occurrences, identified at different levels: 74% at species level (24 species), 16.7% at genus level (8 genera), 2.5% at family level (1 family), 4.8% at order level (2 orders) and 1.8% at class level (1 class). Crustaceans in the Malacostraca class accounted for half of the total number of observed taxa other than fish (Fig. 2), while molluscs accounted for almost all the other half (10 Gastropoda, 6 Cephalopoda and 1 Bivalvia), except for one *Scyphozoa*, only identified at the class level.

### Table 4.

List of taxa other than fish, ordered by phylum, class, order, family and species, with their total abundance (number of individuals)

Phylum	Class	Order	Family	Taxon	Nt
Arthropoda	Malacostraca	Decapoda	Galatheidae	Galathea sp.	8
Arthropoda	Malacostraca	Decapoda	Inachoididae	Stenorhynchus sp.	7
Arthropoda	Malacostraca	Decapoda	Menippidae	Menippe nodifrons Stimpson, 1859	1
Arthropoda	Malacostraca	Decapoda	Ocypodidae	Afruca tangeri (Eydoux, 1835)	2
Arthropoda	Malacostraca	Decapoda	Palaemonidae	Macrobrachium vollenhoveni (Herklots, 1857)	269
Arthropoda	Malacostraca	Decapoda	Palaemonidae	Nematopalaemon hastatus (Aurivillius, 1898)	1
Arthropoda	Malacostraca	Decapoda	Penaeidae	Holthuispenaeopsis atlantica (Balss, 1914)	1
Arthropoda	Malacostraca	Decapoda	Penaeidae	Penaeus kerathurus (Forskål, 1775)	16
Arthropoda	Malacostraca	Decapoda	Penaeidae	Penaeus monodon Fabricius, 1798	2
Arthropoda	Malacostraca	Decapoda	Penaeidae	Penaeus notialis Pérez Farfante, 1967	17,64
Arthropoda	Malacostraca	Decapoda	Portunidae	Callinectes sp.	1,714
Arthropoda	Malacostraca	Decapoda	Portunidae	Callinectes amnicola (Rochebrune, 1883)	5,395

Phylum	Class	Order	Family	Taxon	Nt
Arthropoda	Malacostraca	Decapoda	Portunidae	Callinectes pallidus (Rochebrune, 1883)	1,242
Arthropoda	Malacostraca	Decapoda	Portunidae	Sanquerus validus (Herklots, 1851)	1
Arthropoda	Malacostraca	Decapoda	Sesarmidae	Guinearma huzardi (Desmarest, 1825)	4
Arthropoda	Malacostraca	Decapoda	Xanthidae	Panopeus africanus Milne-Edwards, 1867	17
Arthropoda	Malacostraca	Decapoda	unidentified	Decapoda	767
Arthropoda	Malacostraca	Stomatopoda	Squillidae	Squilla mantis (Linnaeus, 1758)	72
Mollusca	Bivalvia	Arcida	Arcidae	Senilia senilis (Linnaeus, 1758)	153
Mollusca	Cephalopoda	Myopsida	Loliginidae	<i>Loliginidae</i> gen. sp.	512
Mollusca	Cephalopoda	Myopsida	Loliginidae	Loligo vulgaris Lamarck, 1798	5
Mollusca	Cephalopoda	Octopoda	Octopodidae	Octopus vulgaris Cuvier, 1797	11
Mollusca	Cephalopoda	Sepiida	Sepiidae	<i>Sepia</i> sp.	778
Mollusca	Cephalopoda	Sepiida	Sepiidae	<i>Sepia bertheloti</i> d'Orbigny [in Férussac & d'Orbigny], 1835	15
Mollusca	Cephalopoda	Sepiida	Sepiolidae	<i>Sepiola</i> sp.	1
Mollusca	Gastropoda	Aplysiida	Aplysiidae	<i>Aplysia</i> sp.	5
Mollusca	Gastropoda	Neogastropoda	Melongenidae	Pugilina morio (Linnaeus, 1758)	66
Mollusca	Gastropoda	Neogastropoda	Muricidae	Bolinus cornutus (Linnaeus, 1758)	90
Mollusca	Gastropoda	Neogastropoda	Muricidae	Hexaplex duplex (Röding, 1798)	416
Mollusca	Gastropoda	Neogastropoda	Muricidae	<i>Murex</i> sp.	67
Mollusca	Gastropoda	Neogastropoda	Volutidae	<i>Cymbium</i> sp.	14
Mollusca	Gastropoda	Neogastropoda	Volutidae	Cymbium cymbium (Linnaeus, 1758)	2
Mollusca	Gastropoda	Neogastropoda	Volutidae	Cymbium glans (Gmelin, 1791)	3
Mollusca	Gastropoda	Neogastropoda	Volutidae	Cymbium pepo (Lightfoot, 1786)	14
Mollusca	Gastropoda	Nudibranchia	unidentified	Nudibranchia	1
Cnidaria	Scyphozoa	unidentified	unidentified	Scyphozoa	2,937

# Temporal coverage

Data range: 1979-12-17 - 2013-5-15.

Simier M et al

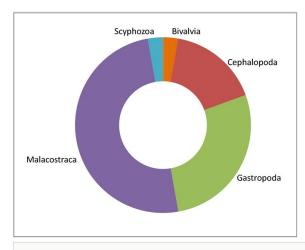


Figure 2. doi

Proportion per class (in number of taxa) of taxa other than fish in the PPEAO database. Bivalvia : 1 taxa, Cephalopoda : 6 taxa, Gastropoda : 10 taxa, Malacostraca : 18 taxa, *Scyphozoa* : 1 taxa.

# **Usage rights**

Use license: Other

IP rights notes: This work is licensed under a <u>Creative Commons Attribution Non</u> <u>Commercial (CC-BY-NC) 4.0 License</u>

## Data resources

**Data package title:** The PPEAO experimental fishing dataset: Fish from West African estuaries, lagoons and reservoirs

Resource link: https://www.gbif.org/dataset/41f549a6-c7ae-4460-8b2b-3333b1a036cd

Number of data sets: 1

**Data set name:** PPEAO - Pêches scientifiques. Peuplements de poissons des écosystèmes estuariens, lagunaires et continentaux d'Afrique de l'Ouest

Character set: UTF-8

Download URL: http://ipt.gbif.fr/archive.do?r=ppeao-pechexp

Data format: Darwin Core Archive format

Data format version: 1.0

Column label	Column description
id	The unique identifier of the Occurrence
modified	The most recent date-time on which the resource was changed
collectionID	An identifier for the collection or dataset from which the record was derived
institutionCode	The name (or acronym) in use by the institution having custody of the object(s) or information referred to in the record
collectionCode	The name, acronym, coden or initialism identifying the collection or dataset from which the record was derived
basisOfRecord	The specific nature of the data record
informationWithheld	Additional information that exists, but that has not been shared in the given record
dataGeneralizations	Actions taken to make the shared data less specific or complete than in its original form
occurrenceID	The unique identifier of the Occurrence (=id)
catalogNumber	A unique identifier for the record within the dataset or collection
recordNumber	An identifier given to the Occurrence at the time it was recorded
recordedBy	A list (comma separated) of names of people responsible for recording the original Occurrence. The primary collector or observer is listed first
individualCount	The number of individuals represented present at the time of the Occurrence
organismQuantity	A number or enumeration value for the quantity of organisms
organismQuantityType	The type of quantification system used for the quantity of organisms
sex	The sex of the biological individual(s) represented in the Occurrence
establishmentMeans	The process by which the biological individual(s) represented in the Occurrence became established at the location
associatedMedia	A list (concatenated and separated) of identifiers (publication, global unique identifier, URI) of media associated with the Occurrence
samplingProtocol	The name of the method or protocol used during an Event
eventDate	The date when the Event was recorded (dd/mm/yyyy)
eventTime	The time when the Event was recorded (hh:mn:ss)
year	The four-digit year in which the Event occurred, according to the Common Era Calendar
month	The ordinal month in which the Event occurred
day	The integer day of the month on which the Event occurred
habitat	A category or description of the habitat in which the Event occurred

eventRemarks	Comments or notes about the Event
continent	The name of the continent in which the Location occurs
waterBody	The name of the water body in which the Location occurs
country	The name of the country or major administrative unit in which the Location occurs
countryCode	The standard code for the country in which the Location occurs
stateProvince	The name of the next smaller administrative region than country (state, province, canton, department, region etc.) in which the Location occurs
locality	The specific description of the place
minimumElevationInMeters	The lower limit of the range of elevation (altitude, usually above sea level), in metres
maximumElevationInMeters	The upper limit of the range of elevation (altitude, usually above sea level), in metres
minimumDepthInMeters	The lesser depth of a range of depth below the local surface, in metres
maximumDepthInMeters	The greater depth of a range of depth below the local surface, in metres
decimalLatitude	The geographic latitude (in decimal degrees, using the spatial reference system given in geodeticDatum) of the geographic centre of a Location. Positive values are north of the Equator, negative values are south of it. Legal values lie between -90 and 90, inclusive
decimalLongitude	The geographic longitude (in decimal degrees, using the spatial reference system given in geodeticDatum) of the geographic centre of a Location. Positive values are east of the Greenwich Meridian, negative values are west of it. Legal values lie between -180 and 180, inclusive
geodeticDatum	The ellipsoid, geodetic datum or spatial reference system (SRS) upon which the geographic coordinates given in decimalLatitude and decimalLongitude are based
coordinateUncertaintyInMeters	The horizontal distance (in metres) from the given decimalLatitude and decimalLongitude describing the smallest circle containing the whole of the Location
coordinatePrecision	A decimal representation of the precision of the coordinates given in the decimalLatitude and decimalLongitude
identifiedBy	A list (comma separated) of names of people who assigned the Taxon to the subject
dateIdentified	The date on which the subject was identified as representing the Taxon
typeStatus	A list (concatenated and separated) of nomenclatural types (type status, typified scientific name, publication) applied to the subject
scientificName	The full scientific name, with authorship and date information if known
kingdom	The full scientific name of the kingdom in which the taxon is classified

phylum	The full scientific name of the phylum or division in which the taxon is classified
class	The full scientific name of the class in which the taxon is classified
order	The full scientific name of the order in which the taxon is classified
family	The full scientific name of the family in which the taxon is classified
genus	The full scientific name of the genus in which the taxon is classified
subgenus	The full scientific name of the subgenus in which the taxon is classified
specificEpithet	The name of the first or species epithet of the scientificName
infraspecificEpithet	The name of the lowest or terminal infraspecific epithet of the scientificName, excluding any rank designation
taxonRank	The taxonomic rank of the most specific name in the scientificName
scientificNameAuthorship	The authorship information for the scientificName formatted according to the conventions of the applicable nomenclaturalCode
vernacularName	A common or vernacular name

# Additional information

## Detailed description of the dataset

We now provide a detailed description of the climate, geography, sampling protocol and main characteristics of the assemblages in each monitored ecosystem in chronological order. In the case of the Sine Saloum delta, which was the target for several research projects from the 1990s to the 2000s, all the sampling periods are included in the same section. Conversely, the Bamboung MPA, situated in the Sine Saloum delta, was the subject of a particular monitoring programme and is described separately. Sampling in 1993 in Guinea-Bissau and monitoring of the Urok Islands MPA between 2011 and 2013 are also described separately because they had different objectives.

## Ebrié lagoon (Côte d'Ivoire)

Sample collectors: Jean-Jacques Albaret, Jean-Marc Ecoutin and Jean Raffray.

The largest coastal lagoon in West Africa extends around Abidjan, over approximately 130 km along the coast of Côte d'Ivoire (Fig. 3). It is located between 5.2° and 5.45° North and 3.7° and 4.8° West. It never exceeds 7 km in width for an average depth of 4.8 m and a surface area of 566 km<sup>2</sup> (Durand et al. 1994). This lagoon is subject to a double influence: freshwater influence from rainfall and river flow, especially from the Comoé River situated at the East end of the lagoon and marine influence via the Vridi canal which provides permanent access to the sea. There are three distinct seasons: a dry season from January to April, a rainy season from May to August and a flood season from September to December (Durand and Chantraine 1982).



# Figure 3. doi

Map of Côte d'Ivoire and location of Ebrié lagoon (box).

In the 1970s, a comprehensive research programme on the environment and the aquatic resources of the Ebrié lagoon was conducted (Durand et al. 1994). This included a study of the fish assemblages of the lagoon conducted by scientists from Orstom and "*Centre de Recherches Océanographiques*" of Abidjan, from December 1979 to August 1982. The aim of the study was to describe the distribution and functioning of fish assemblages in relation to changes in environmental conditions in space and over time. The results are summarised in a book on environment and aquatic resources of Côte d'Ivoire (Durand et al. 1994) by Albaret (1994) and in a more recent article by Ecoutin et al. (2005). Several other publications, based on these data, describe the ecology and the biology of the main lagoon fish species.

Based on preliminary studies, the Ebrié lagoon was divided into six sectors. The Vridi canal separates two dissymetric parts: sectors I and II are located in the east part and sectors IV to VI in the west part. In the centre, sector III is directly influenced by the Atlantic Ocean via the Vridi canal. In the sampling protocol of the fish assemblages, around 80 sampling sites were defined covering all six sectors.

Two kinds of sampling gear were used: trawls and purse seines. The trawls had the following characteristics: vertical opening 1.5 m – headrope 10 m – mesh size 20 mm. The 137 trawl hauls were only conducted in sector III, the most maritime area of the Ebrié lagoon, from December 1979 to August 1982. The purse seine (300 m long, 18 m deep with a 14 mm mesh size) was used to sample the whole Ebrié lagoon in a total of 406 hauls. The most extreme sectors (I, V and VI) were only sampled in two seasons: in the middle of the dry season (February and March 1981) and at the end of the rainy season – beginning of the flood season (October 1980 and August-September 1981). The central sectors (II, II and IV) were sampled at approximately two-monthly intervals, alternating between the west and the east part of the lagoon, between February 1980 and October 1981. Finally, the bay of Cocody, located in the town of Abidjan, was sampled monthly with

a purse seine from October 1980 to October 1981 and the results were published by Albaret and Ecoutin (1990).

Sampling of Ebrié lagoon recorded 6,537 fish occurrences, corresponding to 60 families and 113 taxa, all identified at the species level (Table 5). The Clupeidae family clearly dominated the fish assemblages, with *Ethmalosa fimbriata* accounting for more than 70% of the occurrences, followed by *Sardinella maderensis* (7%). Other families were also well represented: Carangidae with *Chloroscombrus chrysurus* (2.8%), Claroteidae with *Chrysichthys maurus* and *Chrysichthys nigrodigitatus* (2.4 and 1.6%, respectively), Paralichthyidae with *Citharichthys stampflii* (2.1%) and Gerreidae with *Gerres nigri* and *Eucinostomus melanopterus* (2.1 and 0.9%, respectively).

#### Table 5.

List of the 20 main fish taxa identified in the Ebrié lagoon, with their total abundance (number of individuals) and their proportion (%). These taxa represent 97.5% of the total number of fish caught.

Order	Family	Species	Nt	Proportion
Clupeiformes	Clupeidae	Ethmalosa fimbriata (Bowdich, 1825)	350,416	70.22
Clupeiformes	Clupeidae	Sardinella maderensis (Lowe, 1838)	35,490	7.11
Perciformes	Carangidae	Chloroscombrus chrysurus (Linnaeus, 1766)	14,147	2.83
Siluriformes	Claroteidae	Chrysichthys maurus (Valenciennes, 1840)	12,004	2.41
Pleuronectiformes	Paralichthyidae	Citharichthys stampflii (Steindachner, 1894)	10,659	2.14
Perciformes	Gerreidae	Gerres nigri Günther, 1859	10,646	2.13
Siluriformes	Claroteidae	Chrysichthys nigrodigitatus (Lacepède, 1803)	8,197	1.64
Elopiformes	Elopidae	Elops lacerta Valenciennes, 1847	7,772	1.56
Perciformes	Haemulidae	Pomadasys jubelini (Cuvier, 1830)	7,620	1.53
Perciformes	Sciaenidae	Pseudotolithus elongatus (Bowdich, 1825)	4,963	0.99
Perciformes	Gerreidae	Eucinostomus melanopterus (Bleeker, 1863)	4,270	0.86
Perciformes	Haemulidae	Brachydeuterus auritus (Valenciennes, 1832)	3,542	0.71
Siluriformes	Claroteidae	Chrysichthys auratus (Geoffroy Saint-Hilaire, 1809)	2,992	0.60
Perciformes	Carangidae	Caranx senegallus Cuvier, 1833	2,617	0.52
Siluriformes	Schilbeidae	Parailia pellucida (Boulenger, 1901)	2,293	0.46
Cichliformes	Cichlidae	Coptodon guineensis (Günther, 1862)	2,013	0.40
Perciformes	Polynemidae	Polydactylus quadrifilis (Cuvier, 1829)	1,918	0.38
Clupeiformes	Clupeidae	Pellonula leonensis Boulenger, 1916	1,774	0.36
Perciformes	Carangidae	Selene dorsalis (Gill, 1863)	1,698	0.34

Order	Family	Species	Nt	Proportion
Cichliformes	Cichlidae	Sarotherodon melanotheron Rüppell, 1852	1,692	0.34

During these sampling campaigns, 16 taxa other than fish were recorded, corresponding to 1,007 occurrences: 69% of the individuals were identified at the species level, 24% at the genus level, 0.5% at the family level and 6% at the class level. They were mainly penaeid shrimps *Penaeus notialis*, jellyfish (*Scyphozoa*) and crabs belonging to the genus *Callinectes*.

## Sine Saloum estuary (Senegal)

<u>Sample Collectors</u>: Jean-Jacques Albaret, Papa Samba Diouf, Jean Raffray, Oumar Sadio, Luis Tito de Morais and Guy Vidy.

The Sine Saloum delta is located 100 km south of Dakar and north of the Gambia River and Casamance estuaries between 13.6° and 14.2° North and 15.8° and 16.8° West (Fig. 4). It has three main branches from north to south: the Saloum, the Diomboss and the Bandiala. These branches are shallow (10 to 15 m deep in the centre of the channel, with a maximum depth of 25 m in some places). The branches are interconnected by a dense network of seawater creeks locally named "bolongs", resulting in two groups of islands, partially covered with mangrove. Eight ecological zones have been defined in the Sine Saloum delta (Diouf 1996): Z1 to Z3 in the Bandiala, Z4 in the Diomboss, considered as homogeneous and Z5 to Z8 in the Saloum. The estuary drains a watershed of 29,720 km<sup>2</sup>. The Sudanese type climate is characterised by two seasons: a short, wet and warm season from July to October and an extended dry season, cool from November to March and warm from April to June. Due to the very low gradient of the watershed and the lack of rain, the Sine Saloum is an inverse estuary, i.e. salinity increases upstream, particularly in the Saloum branch. The fish assemblages in this delta have been studied in several research programmes since the early 1990s.

## The 1990s

In the early 1990s, a research programme was conducted in the Sine Saloum delta by Orstom and the "*Centre de Recherche Océanographique de Dakar Thiaroye*" (CRODT), part of the "*Institut Sénégalais de Recherches Agricoles*" (ISRA), with the collaboration of the "*Ecosystèmes Lagunaires*" laboratory belonging to Montpellier University, France. This research programme was funded by Orstom. The dataset contains data collected between 1990 and 1997 by the two components of the programme. The "adult and subadult fish assemblages" component was conducted by Jean-Jacques Albaret and the results were published by Diouf (1996) and later by Simier et al. (2004). For the "juvenile fish assemblages" component, conducted by Guy Vidy (Vidy 2000), the dataset specifically comprises data collected using fyke nets.

Two types of fishing gear were used to sample adult and subadult fish assemblages: beach seines and purse seines. Samplings using a "long" beach seine (180 m long, 9 m deep

with a 25 mm mesh) were conducted in April, June and September 1990. In December 1990, a few trials were conducted using a "truncated" beach seine and a 100 m long purse seine. From April 1991 to May 1993, a standardised sampling protocol was used with a purse seine 250 m long, 18 m deep with a 14 mm mesh size. Ten sampling sites were defined covering the eight zones of the Sine Saloum delta. On each sampling occasion, each site was sampled twice, one haul in the middle of the channel and the other near the bank, to obtain a representative picture of the diverse habitats. All the sites were sampled at two or three monthly intervals, except the two sites in zone Z8, upstream of the Saloum, which were sampled only twice: once during the wet season (October 1992) and once during the dry season (February 1993). A few "off-protocol" surveys were also done, using the same purse seine, but without following the standardised protocol. Surveys carried out in July, August and September 1994 only covered small "bolongs" fish assemblages. Finally, a last survey was carried out in January 1997 following the standardised protocol.



#### Figure 4. doi

Map of Senegal showing the location of the Sine-Saloum delta (box).

The study of juvenile fish assemblages began at the end of 1994 and ended at the beginning of 1997 (Vidy 2000). Only the mangrove area was sampled. After a period of adjustment of the sampling technique and gear, the survey lasted two years. The main sampling gear was a fyke net 2.5 m long and 0.4 m in diameter, inspired by the "*capéchades*" used in the South of France. The net was completed by two wings each 1.5 m long and by a 4 m long "wall" to guide the fish towards the trap. The mesh size was 6 mm for the wall and 3 mm for the second half of the trap. Sampling took place every month at night during the new moon phase, at flood tide to catch the fish entering the mangrove corridors. Two successive strategies were used. In 1995, three sites were sampled on two consecutive nights, with four traps, giving an eight samples set per site and per month. This period was dedicated to the characterisation of seasonal variability of the juvenile fish community. In 1996, three more sites were added and the six sites were sampled on only

one night using six traps. The aim of this strategy was to obtain details on the spatial organisation of juvenile fish.

## Early 2000s

In the early 2000s, the Sine Saloum delta was chosen by the RAP research unit for a comparative study with the nearby Gambia River estuary. The research programme was funded by IRD. The aim of this comparative study of the fish assemblages between the inverse Sine Saloum estuary and the normal Gambia River estuary was to better understand the impact of a major climatic disturbance, hypersalinity. For this reason, more samplings were conducted in the hypersaline upstream area of the Saloum than in the 1990s.

Concerning the sampling of adult and subadult fish assemblages in the main channels, a preliminary survey was conducted in March 2002, followed by three surveys using the same standardised protocol: in May 2002 (dry and warm season), October 2002 (wet and warm season) and March 2003 (dry and cool season). During each survey, 30 purse seine hauls were done at 18 sampling sites (13 in the Saloum, one in the Diomboss and four in the Bandiala). As in the 1990s, most of the sites were sampled twice on a given date: one haul in the mid-channel and the other one close to the bank. In the Saloum, six sites were sampled only once per survey, as well as the two Bolong Dioto sites in the Bandiala. The sampling gear was a purse seine 250 m long, 18 m deep with a 14 mm mesh size. The results were published by Ecoutin et al. (2010). Two additional surveys, not using the standardised protocol, were carried out in 2004.

The main fishing gear used for the sampling of juvenile fish assemblages was a fyke net, which was also used in the Gambia River estuary during the same period (Vidy et al. 2004). The gear comprised two parts: the first was a "wall" 8 m long, 3 m high with an 8 mm mesh size. The "wall" was used to guide the fish towards the second part of the trap, the fyke net itself, 3 m long and 0.4 m in diameter, with two wings each 2.5 m long. The mesh size of the fyke net was 6 mm. For each survey, eight traps were deployed at each site for one night, in or near the mangrove, at a maximum depth of 3 m. Fish sampling was carried out in the new moon phase, at flood tide, in order to catch the fish entering the mangrove corridors.

## Years 2005-2006

In 2005 and 2006, scientists of the RAP research unit chose to focus on the biological indicators of the state of health of fish populations and assemblages. The aim was to develop a set of indicators that could be analysed jointly to assess the extent of a disturbance in aquatic ecosystems. This work was conducted in the context of the GIBAO project (*Groupement Indicateurs Biologiques d'Afrique de l'Ouest*). It was funded by IRD, with financial help from the Sub-Regional Fisheries Commission (CSRP) of West Africa, as part of the Regional Partnership for Coastal and Marine conservation (PRCM).

Targeted operations were conducted in the form of purse seine fish samplings. Six sampling sites were defined, one in the uspstream area of the Bandiala (zone 3), the five

others in the Saloum (zones 6, 7 and 8), not including the mouth area. During each survey, between 3 and 9 stations were sampled per site. Samplings were made using a purse seine 250 m long, 18 m deep with a 14 mm mesh size. All the hauls were classified as "off protocol" because they did not cover the entire Sine Saloum delta.

## General description of catch data

The consecutive research programmes in the Sine Saloum delta recorded 8,567 fish occurrences, in all the periods combined, corresponding to 56 families and 126 taxa, 95.5% of them being identified at the species level, 2.5% at the genus level and 2% at the family level (Table 6). The Clupeidae family dominated the assemblages, 35% of the occurrences were *Sardinella maderensis* and 22% *Ethmalosa fimbriata*. Cichlidae were well represented with three species: *Sarotherodon melanotheron* (10% of occurrences), *Hemichromis fasciatus* and *Coptodon guineensis* (less abundant with 0.4 and 0.3% occurrences, respectively). Pristigasteridae *Ilisha africana* accounted for 8.7% of occurrences, while Haemulidae *Brachydeuterus auritus* and Carangidae *Chloroscombrus chrysurus* accounted for 3.2 and 2.3% of occurrences, respectively. Gerreidae, with *Gerres nigri* (5%) and *Eucinostomus melanopterus* (3.3%) and Mugilidae (*Chelon dumerili, Neochelon falcipinnis, Parachelon grandisquamis, Mugil cephalus* and *Mugil curema*) also represented a significant component (3.6%) of the fish assemblages in the Sine Saloum delta.

#### Table 6.

List of the 22 main fish taxa identified in the Sine Saloum delta, with their total abundance (number of individuals) and their proportion (%). These taxa represent 98% of the total number of fish caught.

Order	Family	Species	Nt	Proportion
Clupeiformes	Clupeidae	Sardinella maderensis (Lowe, 1838)	119,980	34.56
Clupeiformes	Clupeidae	Ethmalosa fimbriata (Bowdich, 1825)	74,947	21.59
Cichliformes	Cichlidae	Sarotherodon melanotheron Rüppell, 1852	34,928	10.06
Clupeiformes	Pristigasteridae	Ilisha africana (Bloch, 1795)	30,015	8.65
Perciformes	Gerreidae	Eucinostomus melanopterus (Bleeker, 1863)	17,852	5.14
Perciformes	Gerreidae	Gerres nigri Günther, 1859	11,530	3.32
Perciformes	Haemulidae	Brachydeuterus auritus (Valenciennes, 1832)	11,115	3.20
Perciformes	Carangidae	Chloroscombrus chrysurus (Linnaeus, 1766)	8,102	2.33
Mugiliformes	Mugilidae	Chelon dumerili (Steindachner, 1870)	5,436	1.57
Perciformes	Polynemidae	Galeoides decadactylus (Bloch, 1795)	3,596	1.04
Clupeiformes	Clupeidae	Pellonula leonensis Boulenger, 1916	2,909	0.84
Perciformes	Haemulidae	Pomadasys perotaei (Cuvier, 1830)	2,612	0.75

Order	Family	Species	Nt	Proportion
Perciformes	Monodactylidae	Monodactylus sebae (Cuvier, 1829)	2,568	0.74
Mugiliformes	Mugilidae	Neochelon falcipinnis (Valenciennes, 1836)	2,048	0.59
Perciformes	Sciaenidae	Pseudotolithus elongatus (Bowdich, 1825)	2,002	0.58
Mugiliformes	Mugilidae	Parachelon grandisquamis (Valenciennes, 1836)	1,941	0.56
Mugiliformes	Mugilidae	Mugil cephalus Linnaeus, 1758	1,896	0.55
Cyprinodontiformes	Procatopodidae	Aplocheilichthys spilauchen (Duméril, 1861)	1,698	0.49
Perciformes	Haemulidae	Pomadasys jubelini (Cuvier, 1830)	1,530	0.44
Cichliformes	Cichlidae	Hemichromis fasciatus Peters, 1857	1,340	0.39
Mugiliformes	Mugilidae	Mugil curema Valenciennes, 1836	1,295	0.37
Cichliformes	Cichlidae	Coptodon guineensis (Günther, 1862)	952	0.27

During the samplings in the Sine Saloum delta, 969 occurrences representing 14 taxa other than fish were also recorded, of which 66.7% were identified at the species level, 18.3% at the genus level, 7.9% at the family level and 7% at the order level. Most of the occurrences corresponded to shrimps *Penaeus notialis* and crabs *Callinectes amnicola*. Some cephalopoda (*Loliginidae* and *Sepia*) were also quite often collected.

## Fatala Estuary & Dangara inlet (Guinea)

Sample Collectors: Jean-Jacques Albaret, Eric Baran.

In order to assess the influence of the riverine system on the estuarine ichthyfauna, a comparative study was conducted in Guinea between January 1993 and March 1994. The aim of the study was to compare the fish assemblages in the estuary of the Fatala River with those in the neighbouring Dangara inlet, located 20 km away and not connected to a river. This study was conducted by Eric Baran for his PhD thesis (Baran 1995), which was directed by Christian Lévêque and advised by Jean-Jacques Albaret. The whole research programme was funded by Orstom, in cooperation with the inland fisheries department of the "*Centre National des Sciences Halieutiques de Boussoura*" (CNSHB). The study area was located in the coastal zone of Boffa, which belongs to the "Southern Rivers" region (Fig. 5). It is located between 10° and 10.3° North and 14° and 14.25° West. The tropical wet climate is characterised by a dry season from November to May and a wet season from June to October with peak rainfall in July. Rainfall is very high (approximately 3,500 mm/ year) with the hydrological cycle reaching a maximum in August or September (Baran 1995).

In the Fatala estuary, the estuarine zone is limited by a rock sill 60 km upstream which stops both the dynamic and saline actions of the tide. As the area 10 km upstream of the estuarine zone could not be accessed by boat, sampling was limited to the downstream 50 kilometres. Two fishing gears, a purse seine and gillnets, were used alternately every

month, to obtain a comprehensive description of fish assemblage variability. The purse seine (250 m long, 18 m deep with a 14 mm mesh size) was used every two months from January 1993 to January 1994, at eight equidistant sites, one of which was located in the ocean in front of the river mouth. Each site was sampled during daylight, each time with two hauls, one haul in the mid-channel and the other as near as possible to the bank (minimum water level: 2 m). The gillnets were set up in parallel and close to the bank, in order to provide a better sampling of riparian fish assemblages. A gillnet set was composed of ten panels of different mesh size (10, 12.5, 15, 17.5, 20, 22.5, 25, 30, 35 and 40 mm). Each panel was 25 m long and 2 m deep. Four sampling sites, the same as those used for the purse seine samplings, were located 3, 17, 33 and 46 km from the mouth, respectively. At each site, four "stations" were defined, corresponding to two subsequent nights on both sides of the estuary. In the Dangara inlet, three sites were defined. Dangara surveys took place immediately before or after those in the Fatala estuary, i.e. every two months. Only purse seine samplings were performed, twice at each site as in the Fatala estuary (mid-channel and close to the bank).



## Figure 5. doi

Map of Guinea showing the location of the Fatala estuary and the Dangara inlet (box).

Together, the samplings performed during this study in Guinea recorded 3,910 fish occurrences, corresponding to 40 families and 86 taxa, 99.8% of which being identified at the species level and 0.2% at the genus level (Table 7). The Pristigasteridae *llisha africana* dominated the fish assemblages with 35.3% of the occurrences, followed by the Sciaenidae *Pseudotolithus elongatus* (14%) and the Carangidae *Chloroscombrus chrysurus* (8.5%). Clupeidae *Sardinella maderensis*, *Ethmalosa fimbriata* and *Pellonula leonensis* represented 8.7%, 7.1% and 4.4% of the occurrences, respectively. Haemulidae *Brachydeuterus auritus* accounted for 4.2% of the occurrences. Mugilidae were rare in the Fatala estuary and the Dangara inlet, except for *Neochelon falcipinnis* and *Parachelon grandisquamis* (2% each). The same applies to the Gerreidae family, which was only represented by *Eucinostomus melanopterus* (0.7%).

## Table 7.

List of the 20 main fish taxa identified in the Fatala Estuary and the Dangara inlet, with their total abundance (number of individuals) and their proportion (%). These taxa represent 96% of the total number of fish caught.

Order	Family	Species	Nt	Proportion
Clupeiformes	Pristigasteridae	<i>llisha africana</i> (Bloch, 1795)	15,753	35.29
Perciformes	Sciaenidae	Pseudotolithus elongatus (Bowdich, 1825)	6,304	14.12
Clupeiformes	Clupeidae	Sardinella maderensis (Lowe, 1838)	3,907	8.75
Perciformes	Carangidae	Chloroscombrus chrysurus (Linnaeus, 1766)	3,793	8.50
Clupeiformes	Clupeidae	Ethmalosa fimbriata (Bowdich, 1825)	3,164	7.09
Clupeiformes	Clupeidae	Pellonula leonensis Boulenger, 1916	1,962	4.40
Perciformes	Haemulidae	Brachydeuterus auritus (Valenciennes, 1832)	1,876	4.20
Mugiliformes	Mugilidae	Neochelon falcipinnis (Valenciennes, 1836)	894	2.00
Perciformes	Polynemidae	Pentanemus quinquarius (Linnaeus, 1758)	882	1.98
Perciformes	Polynemidae	Galeoides decadactylus (Bloch, 1795)	879	1.97
Mugiliformes	Mugilidae	Parachelon grandisquamis (Valenciennes, 1836)	879	1.97
Perciformes	Sciaenidae	Pseudotolithus typus Bleeker, 1863	456	1.02
Scombriformes	Trichiuridae	Trichiurus lepturus Linnaeus, 1758	383	0.86
Perciformes	Drepaneidae	Drepane africana Osório, 1892	333	0.75
Perciformes	Gerreidae	Eucinostomus melanopterus (Bleeker, 1863)	324	0.73
Pleuronectiformes	Cynoglossidae	Cynoglossus senegalensis (Kaup, 1858)	309	0.69
Perciformes	Haemulidae	Pomadasys jubelini (Cuvier, 1830)	268	0.60
Perciformes	Polynemidae	Polydactylus quadrifilis (Cuvier, 1829)	239	0.54
Perciformes	Carangidae	Caranx senegallus Cuvier, 1833	220	0.49
Perciformes	Sciaenidae	Pseudotolithus senegallus (Cuvier, 1830)	171	0.38

Only fish were collected during this study and no information is available about taxa other than fish.

# Bijagos Archipelago & Rio Grande de Buba (Guinea-Bissau)

Sample Collectors: Jean-Jacques Albaret, Papa Samba Diouf and Itaf Deme-Gningue.

The Bijagos Archipelago is located off the coast of Guinea-Bissau between  $10.9^{\circ}$  and  $11.6^{\circ}$ North and  $15.6^{\circ}$  and  $16.5^{\circ}$  West. The Rio Grande de Buba is a small coastal river flowing in the west central region of Guinea-Bissau, between 11.4° and 11.7° North and 15° and 15.5° West. It flows into the Atlantic Ocean in front of the Bijagos Archipelago (Fig. 6).



#### Figure 6. doi

Map of Guinea-Bissau showing the location of the two areas sampled in 1993: the Bijagos archipelago and the Rio Grande de Buba (boxes).

Following a request from the "Centre Canadien d'Etudes et de Coopération Internationale" (CECI), a team from Orstom and the "Centre de Recherche Océanographique de Dakar Thiaroye" (CRODT - Sénégal) carried out a scientific survey in the Bijagos Archipelago at the end of March 1993. This team was composed of Itaf Deme-Gningue and Pape Samba Diouf from CRODT and Jean-Jacques Albaret from Orstom. Scientists and technicians from the Fisheries Department of Guinea-Bissau and from CECI also took part in the survey. Following this survey, a second survey was carried out by the same team in the Rio Grande de Buba at the begining of April 1993 in response to a request from the International Union for Conservation of Nature (IUCN). Jean-Louis Kromer (UICN) participated in this survey. The results of the surveys were published in two scientific reports (Deme-Gningue et al. 1994 and Diouf et al. 1994).

In the Bijagos Archipelago and the Rio Grande de Buba, a sampling plan of 36 and 24 sites, respectively, was followed, considering the diversity of habitats and bathymetry. The GPS positions were recorded for the Bijagos Archipelago, but not for the Rio Grande de Buba. The main fishing gear used was a purse seine (250 m long, 18 m deep with a 14 mm mesh size). At some sites, a beach seine was used to provide information about riparian fish communities. It was used either instead of the purse seine (at sites 25 and 30 in the Bijagos Archipelago) or in addition to it (at sites 32 and 34 in the Bijagos Archipelago and sites 1 and 10 in the Rio Grande de Buba). This beach seine was 50 m long, 2 m depth with a 30 mm size for the wings and 14 mm mesh for the bunt.

The two surveys performed in 1993 in the Bijagos Archipelago and the Rio Grande de Buba in Guinea-Bissau recorded 258 fish occurrences, corresponding to 43 families and 60

taxa; all fish were identified at the species level (Table 8). The Carangidae *Chloroscombrus chrysurus* dominated the assemblages with 51.5% of occurrences. The Gerreidae *Eucinostomus melanopterus* and *Gerres nigri* accounted for 17.6 and 5.4% of occurrences, respectively. The two Clupeidae *Sardinella maderensis* and *Ethmalosa fimbriata* accounted for 7.7% and 1.4% and the Pristigasteridae *llisha africana* 2.1%, respectively.

#### Table 8.

List of the 20 main fish taxa identified in the Bijagos Archipelago and the Rio Grande de Buba during the 1993 survey, with their total abundance (number of individuals) and their proportion (%). These taxa represent 97.5% of the total number of fish caught.

Order	Family	Species	Nt	Proportion
Perciformes	Carangidae	Chloroscombrus chrysurus (Linnaeus, 1766)	2,727	51.50
Perciformes	Gerreidae	Eucinostomus melanopterus (Bleeker, 1863)	931	17.58
Clupeiformes	Clupeidae	Sardinella maderensis (Lowe, 1838)	407	7.69
Perciformes	Gerreidae	Gerres nigri Günther, 1859	286	5.40
Clupeiformes	Pristigasteridae	<i>llisha africana</i> (Bloch, 1795)	112	2.12
Perciformes	Lethrinidae	Lethrinus atlanticus Valenciennes, 1830	105	1.98
Mugiliformes	Mugilidae	Chelon dumerili (Steindachner, 1870)	96	1.81
Clupeiformes	Clupeidae	Ethmalosa fimbriata (Bowdich, 1825)	74	1.40
Perciformes	Haemulidae	Pomadasys perotaei (Cuvier, 1830)	72	1.36
Albuliformes	Albulidae	Albula vulpes (Linnaeus, 1758)	50	0.94
Perciformes	Drepaneidae	Drepane africana Osório, 1892	49	0.93
Perciformes	Polynemidae	Galeoides decadactylus (Bloch, 1795)	47	0.89
Myliobatiformes	Dasyatidae	Fontitrygon margaritella (Compagno & Roberts, 1984)	45	0.85
Mugiliformes	Mugilidae	Mugil curema Valenciennes, 1836	42	0.79
Tetraodontiformes	Tetraodontidae	Ephippion guttifer (Bennett, 1831)	28	0.53
Scombriformes	Scombridae	Scomberomorus tritor (Cuvier, 1832)	20	0.38
Perciformes	Acanthuridae	Acanthurus monroviae Steindachner, 1876	19	0.36
Elopiformes	Elopidae	Elops lacerta Valenciennes, 1847	19	0.36
Perciformes	Ephippidae	Chaetodipterus lippei Steindachner, 1895	17	0.32
Pleuronectiformes	Paralichthyidae	Citharichthys stampflii (Steindachner, 1894)	16	0.30

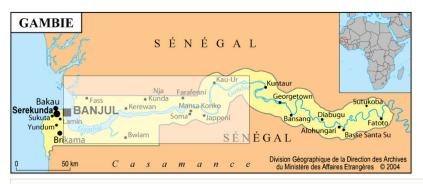
During these two surveys, 28 occurrences of taxa other than fish were identified. They belonged to five taxa, mainly shrimp *Penaeus notialis* and crabs belonging to the genus *Callinectes*.

# Gambia estuary (Gambia)

<u>Sample Collectors</u>: Jean-Jacques Albaret, Famara Darboe, Jean, Luis Tito de Morais and Guy Vidy.

At the begining of the 2000s, the Gambia River estuary was chosen by the RAP research unit of IRD as a reference ecosystem for a comparison of West African estuarine fish assemblages. The Gambia River estuary has rarely been disturbed by drought and functions like a "normal" estuary, with no upstream dams; it is surrounded by an abundant mangrove in good condition, with little pollution and subject to low fishing pressure.

A joint IRD/Gambian Fisheries Department research programme was conducted from 2001 to 2003, for the "Evaluation of the fish resources and estuarine resources stewardship of the Gambia River". It was funded by the French Department for Cultural Action and Cooperation (SCAC). The study area comprised the lower, middle and upper estuary, from Banjul at the mouth to Deer Island 220 km upstream (Fig. 7). The Gambia estuary is located between 13.2° and 13.7° North and 15° and 16.6° West. In this region, the wet season extends from June to October, with peak rainfall in August. The cool dry season lasts from November to March and the warm dry season from April to June.



## Figure 7. doi

Map of Gambia showing the location of the estuarine zone of the river sampled in 2000-2002 (box).

Five surveys were conducted to characterise the adult and subadult fish assemblages in the main stream of the Gambia River estuary, covering the whole hydrological cycle. Not all the subsequently sampled sites were visited during the preliminary survey (November 2000), whereas six of the originally envisaged sites were abandoned after the preliminary survey. During each of the four following surveys (June 2001, September 2001, December 2001 and April 2002), 44 sites were sampled, only using a purse seine (250 m long, 18 m deep with a 14 mm mesh size). The results were published by Albaret et al. (2004) and Simier et al. (2006).

Eight surveys were conducted between September 2001 and November 2003 to study mangrove juvenile fish assemblages. The first two surveys in 2001 enabled the sampling

protocol to be adjusted. Then, in 2002 and 2003, three surveys per year were conducted between May and November, the season of maximum juvenile recruitment, at six sites along the estuary. The main gear used to sample juvenile fish was the same as that used in the Sine Saloum delta during the same period (see above). The results were published by Vidy et al. (2004).

Together, the samplings performed in the Gambia River estuary recorded 3,710 fish occurrences, corresponding to 40 families and 92 taxa, almost all identified at the species level (Table 9). The Sciaenidae *Pseudotolihus elongatus* was predominant, accounting for 35.8% of the occurrences, followed by the Clupeidae *Ethmalosa fimbriata* (22.1%) and the Pristigasteridae *Ilisha africana* (11.7%). Another Clupeidae, *Sardinella maderensis*, accounted for 6.4% of the occurrences and the Mugilidae *Parachelon grandisquamis* for 3.5%. Unlike the other ecosystems studied, three freshwater fish were identified amongst the 20 main fish taxa in the Gambia River estuary: the two Mochokidae *Synodontis gambiensis* (3.4%) and *Synodontis batensoda* (1.1%) and the Schilbeidae *Schilbe intermedius* (0.6%).

#### Table 9.

List of the 20 main fish taxa identified in the Gambia estuary, with their total abundance (number of individuals) and their proportion (%). These taxa represent 95% of the total number of fish caught.

Order	Family	Species	Nt	Proportion
Perciformes	Sciaenidae	Pseudotolithus elongatus (Bowdich, 1825)	21,342	35.83
Clupeiformes	Clupeidae	Ethmalosa fimbriata (Bowdich, 1825)	13,179	22.13
Clupeiformes	Pristigasteridae	llisha africana (Bloch, 1795)	6,946	11.66
Clupeiformes	Clupeidae	Sardinella maderensis (Lowe, 1838)	3,829	6.43
Mugiliformes	Mugilidae	Parachelon grandisquamis (Valenciennes, 1836)	2,086	3.50
Siluriformes	Mochokidae	Synodontis gambiensis (Günther, 1864)	2,001	3.36
Perciformes	Monodactylidae	Monodactylus sebae (Cuvier, 1829)	1,111	1.87
Clupeiformes	Clupeidae	Pellonula leonensis Boulenger, 1916	889	1.49
Siluriformes	Claroteidae	Chrysichthys maurus (Valenciennes, 1840)	815	1.37
Siluriformes	Mochokidae	Synodontis batensoda Rüppell, 1832	629	1.06
Perciformes	Gerreidae	Eucinostomus melanopterus (Bleeker, 1863)	544	0.91
Siluriformes	Ariidae	Carlarius latiscutatus (Günther, 1864)	498	0.84
Cichliformes	Cichlidae	Sarotherodon melanotheron Rüppell, 1852	474	0.80
Perciformes	Polynemidae	Pentanemus quinquarius (Linnaeus, 1758)	454	0.76
Mugiliformes	Mugilidae	Neochelon falcipinnis (Valenciennes, 1836)	384	0.64
Siluriformes	Schilbeidae	Schilbe intermedius Rüppell, 1832	327	0.55

Order	Family	Species	Nt	Proportion
Perciformes	Haemulidae	Pomadasys perotaei (Cuvier, 1830)	287	0.48
Perciformes	Polynemidae	Polydactylus quadrifilis (Cuvier, 1829)	283	0.48
Cichliformes	Cichlidae	Hemichromis fasciatus Peters, 1857	262	0.44
Gobiiformes	Gobiidae	Porogobius schlegelii (Günther, 1861)	255	0.43

During the survey of the Gambia River estuary, 893 occurrences of taxa other than fish were recorded. They corresponded to 10 taxa, mostly *Callinectes amnicola* and *Penaeus notialis*.

## Selingué and Manantali reservoirs (Mali)

<u>Sample Collectors</u>: Jean-Marc Ecoutin, Raymond Laë, Jean Raffray and Luis Tito de Morais.

In 2002 and 2003, a comparative study was conducted by the RAP research unit of IRD in Mali, to better understand the impact of fishing effort on fish assemblages. This study was funded by the Priority Solidarity Fund (*Fonds de Solidarité Prioritaire* - FSP), part of the French Ministry of Foreign Affairs. The Manantali and Sélingué man-made reservoirs (Fig. 8) were selected because of their similar size and edaphic and environmental properties, but subject to different degrees of fishing pressure: low at Manantali vs. high at Sélingué (Kantoussan 2007). Manantali is located between 12.9° and 13.3° North and 10.2° and 10.4° West and Sélingué is located between 11.2° and 11.6° North and 8° and 8.4° West. Three methods of assessment were combined for this study: fish gillnet sampling, surveys of artisanal fisheries and hydroacoustics (Coll et al. 2007).



#### Figure 8. doi

Map of Mali showing the location of the two reservoirs surveyed in 2002-2003: Manantali and Sélingué (boxes).

Regarding fish gillnet sampling, three surveys were conducted in both reservoirs: a preliminary survey in June 2002, which enabled adjustment of the sampling protocol and two surveys covering the key hydrological seasons: the end of the dry season (June 2003) and the end of the rainy season (October 2003), corresponding to the minimum and the maximum water levels, respectively. A detailed description of the sampling protocol is given in Laë et al. (2006) and Coll et al. (2007). Three zones were defined *a priori* in Manantali reservoir: the dam, the middle zone and the upper zone. The same zones were defined in Sélingué reservoir, separating Bale and Sankarani, the two rivers flowing into the lake. Due to limited accessibility, time and high costs, only two areas in each reservoir were actually sampled: the dam and central zones in Manantali and the dam and central zones on the Sankarani side in Sélingué (Coll et al. 2007).

Sampling was carried out using monofilament gillnet panels with five different mesh sizes (10, 15, 22.5, 45 and 80 mm) joined together to form a gang. Each single mesh panel was 25 m long and 3 m deep. Each gang therefore comprised a fishing area of 375 m<sup>2</sup> (Coll et al. 2007).

Together, the samplings performed in the Manantali and Sélingué reservoirs recorded 1,266 fish occurrences, corresponding to 14 families and 50 taxa, almost all identified at the species level (Table 10). The number of families was particularly low compared to the other ecosystems studied, mostly estuaries and lagoons. It is indeed a freshwater environment with depauperate fauna because of the arid sahel environment and even for Africa freshwater, it is a species poor area. The fish assemblages were also very different, with a strong freshwater component, typically Nilo-Sudanic. Alestidae accounted for a large proportion (42.8%) of the occurrences, with predominantly *Hydrocynus forskahlii* (24.5%), *Brycinus leuciscus* (11.2%) and *Brycinus nurse* (6.2%). The Schilbeidae family came in second place (15.9%), with mainly *Schilbe mystus* (13.6%). Cyprinidae came in third place (12.5%) with *Enteromius macrops* and *Labeo coubie*, representing 7.2 and 2.3% of the occurrences, respectively. The Claroteidae *Chrysichthys auratus* represented 6.6% and the Cichlidae *Hemichromis fasciatus* and *Hemichromis bimaculatus* 3.2 and 2.5%, respectively.

Table 10.

List of the 20 main fish taxa identified in Manantali and Sélingué reservoirs, with their total abundance (number of individuals) and their proportion (%). These taxa represented 94.2% of the total number of fish caught.

Order	Family	Species	Nt	Proportion
Characiformes	Alestidae	Hydrocynus forskahlii (Cuvier, 1819)	992	24.47
Siluriformes	Schilbeidae	Schilbe mystus (Linnaeus, 1758)	552	13.62
Characiformes	Alestidae	Brycinus leuciscus (Günther, 1867)	451	11.12
Cypriniformes	Cyprinidae	Enteromius macrops (Boulenger, 1911)	293	7.23
Siluriformes	Claroteidae	Chrysichthys auratus (Geoffroy Saint-Hilaire, 1809)	265	6.54

Order	Family	Species	Nt	Proportion
Characiformes	Alestidae	Brycinus nurse (Rüppell, 1832)	251	6.19
Cichliformes	Cichlidae	Hemichromis fasciatus Peters, 1857	130	3.21
Perciformes	Latidae	Lates niloticus (Linnaeus, 1758)	112	2.76
Cichliformes	Cichlidae	Hemichromis bimaculatus Gill, 1862	101	2.49
Cypriniformes	Cyprinidae	Labeo coubie Rüppell, 1832	92	2.27
Cichliformes	Cichlidae	Sarotherodon galilaeus (Linnaeus, 1758)	86	2.12
Osteoglossiformes	Mormyridae	Petrocephalus soudanensis Bigorne & Paugy, 1990	76	1.87
Siluriformes	Schilbeidae	Parailia pellucida (Boulenger, 1901)	74	1.83
Cypriniformes	Cyprinidae	Labeo senegalensis Valenciennes, 1842	71	1.75
Osteoglossiformes	Mormyridae	Petrocephalus bovei (Valenciennes, 1847)	67	1.65
Characiformes	Distichodontidae	Distichodus brevipinnis Günther, 1864	45	1.11
Siluriformes	Mochokidae	Synodontis schall (Bloch & Schneider, 1801)	44	1.09
Cypriniformes	Danionidae	Raiamas senegalensis (Steindachner, 1870)	41	1.01
Cichliformes	Cichlidae	Coptodon zillii (Gervais, 1848)	39	0.96
Siluriformes	Claroteidae	Chrysichthys nigrodigitatus (Lacepède, 1803)	36	0.89

During these samplings, only fish were collected and no taxa other than fish were recorded.

## Bamboung MPA (Senegal)

<u>Sample collectors</u>: Jean-Jacques Albaret, Jean Raffray, Oumar Sadio and Luis Tito de Morais.

This dataset is the result of the biological survey of the Bamboung Marine Protected Area (MPA) in Senegal located 130 km south of Dakar, between 13.75° and 13.84° North and 16.5° and 16.56° West, in the Biosphere Reserve of the Sine Saloum Delta (Fig. 4). The Bamboung bolong is a small affluent of the Diomboss, one of the main branches of the Sine Saloum Delta. The MPA covers 68 km<sup>2</sup>, with a wetland zone composed of mangrove and savannah and a water body of approximately 4 km<sup>2</sup>. It is one of the sites chosen for the purpose of demonstration in the "*Narou Heuleuk*" (tomorrow's share) project. It was proposed and driven by the Oceanium, a Senegalese organization for the protection of marine resources, and originally funded by the French Fund for the World Environment *(Fond Français pour l'Environnement Mondial* - FFEM). The biological monitoring of the Bamboung MPA, was implemented by the RAP research unit of IRD and funded from 2008 to 2011 by the French National Research Agency (http://www.agence-nationale-recherche.fr/?Projet=ANR-07-BDIV-0009) as part of the AMPHORE project "Marine Protected Areas: biodiversity conservation tools and sustainable management of fishery

resources" ("Les Aires Marines Protégées: outil de conservation de la biodiversité et de gestion durable des ressources halieutiques"). From 2009 to 2012, this study was part of the CEPIA project of the Sub-Regional Fisheries Commission (*Commission Sous-Régionale des Pêches* - CSRP) entitled "Building together a fisheries management integrating MPA" ("*Construire Ensemble une gestion des Pêches Intégrant les AMP*"), funded by the French Development Agency (AFD) and coordinated by the International Union for Conservation of Nature (IUCN). The Bamboung bolong became a MPA in December 2003, was monitored from March 2003 to December 2012, leading to the publication of a summary report (Ecoutin et al. 2013), and several articles, two of which specifically concerned fish assemblages (Ecoutin et al. 2014; Sadio et al. 2015).

A purse seine (250 m long, 18 m deep with a 14 mm mesh size) was used for all fish samplings. Sampling was conducted three times a year: in March (dry and cool season), in May/June (dry and warm season) and in September/October (wet season). Two different protocols were followed successively. From 2003 to 2007, only the MPA was sampled at 12 sites distributed throughout the 15 km of the bolong. The three surveys conducted in 2003 enabled a reference status to be defined for fish assemblages and the following surveys made it possible to characterize their evolution after the creation of the MPA. From 2008 to 2012, only six sites were kept in the MPA, while for the purpose of comparison, six other sites were selected in the neighboring Sangako bolong, located upstream and subject to fish exploitation, along with four sites in the Diomboss channel, between Bamboung and Sangako bolongs, a total of 16 sites. Finally, in the last year of the study (2012), four additional sites were sampled in the Diomboss channel, downstream from the Bamboung MPA.

Together, the samplings performed in the Bamboung bolong and its surroundings (including Sangako bolong and Diomboss channel) recorded 3,247 fish occurrences, corresponding to 48 families and 97 taxa, almost all identified at the species level (Table 11). The Clupeidae *Ethmalosa fimbriata* (42%) and *Sardinella maderensis* (34.6%) clearly dominated the assemblages, followed by the Carangidae *Chloroscombrus chrysurus* (4.6%), the Mugilidae *Chelon dumerili* (2.9%) and the Pristigasteridae *Ilisha africana* (2.7%). The Gerreidae *Gerres nigri* and *Eucinostomus melanopterus* were also well represented (2.6 and 2.5%, respectively).

Table 11.

List of the 20 main fish taxa identified in the Bamboung MPA and its surroundings, with their total abundance (number of individuals) and their proportion (%). These taxa represent 98.6% of the total number of fish caught.

Order	Family	Species	Nt	Proportion
Clupeiformes	Clupeidae	Ethmalosa fimbriata (Bowdich, 1825)	72,671	41.97
Clupeiformes	Clupeidae	Sardinella maderensis (Lowe, 1838)	59,823	34.55
Perciformes	Carangidae	Chloroscombrus chrysurus (Linnaeus, 1766)	7,996	4.62

Order	Family	Species	Nt	Proportion
Mugiliformes	Mugilidae	Chelon dumerili (Steindachner, 1870)	5,019	2.90
Clupeiformes	Pristigasteridae	Ilisha africana (Bloch, 1795)	4,704	2.72
Perciformes	Gerreidae	Gerres nigri Günther, 1859	4,558	2.63
Perciformes	Gerreidae	Eucinostomus melanopterus (Bleeker, 1863)	4,290	2.48
Perciformes	Haemulidae	Brachydeuterus auritus (Valenciennes, 1832)	2,229	1.29
Siluriformes	Ariidae	Carlarius latiscutatus (Günther, 1864)	2,124	1.23
Mugiliformes	Mugilidae	Neochelon falcipinnis (Valenciennes, 1836)	1,158	0.67
Mugiliformes	Mugilidae	Mugil curema Valenciennes, 1836	848	0.49
Siluriformes	Ariidae	Carlarius parkii (Günther, 1864)	842	0.49
Perciformes	Polynemidae	Galeoides decadactylus (Bloch, 1795)	798	0.46
Perciformes	Haemulidae	Pomadasys perotaei (Cuvier, 1830)	763	0.44
Perciformes	Monodactylidae	Monodactylus sebae (Cuvier, 1829)	654	0.38
Perciformes	Haemulidae	Pomadasys incisus (Bowdich, 1825)	540	0.31
Elopiformes	Elopidae	Elops lacerta Valenciennes, 1847	478	0.28
Mugiliformes	Mugilidae	Parachelon grandisquamis (Valenciennes, 1836)	426	0.25
Cichliformes	Cichlidae	Sarotherodon melanotheron Rüppell, 1852	415	0.24
Mugiliformes	Mugilidae	Mugil bananensis (Pellegrin, 1927)	402	0.23

During this study, 333 occurrences belonging to 16 taxa other than fish were collected; 76.5% were identified at the species level and 23.1% at the genus level. Amongst them, a large number of molluscs were identified (*Hexaplex duplex, Senilia senilis* etc.), as well as crustaceans (*Callinectes amnicola* and *Penaeus notialis*).

# The Banc d'Arguin National Park (Mauritania)

Sample collectors: Raymond Laë and Luis Tito de Morais.

Although the term "MPA" did not yet exist, the first West African MPA was the Banc d'Arguin National Park in Mauritania. The Banc d'Arguin is a coastal ecosystem located on the edge of the Sahara desert, between 19.4° and 20.8° North and 16° and 16.8° West (Fig. 9). Created in 1976, the Banc d'Arguin National Park was classified as a "Ramsar Site" (Ramsar Convention on Wetlands of International Importance, especially as Waterfowl Habitat) in 1982, then added to the UNESCO World Heritage List in 1989. It is the largest MPA in West Africa, with more than 12,000 km<sup>2</sup> equally divided between a marine and a terrestrial zone (Sadio 2015).



## Figure 9. doi

Map of Mauritania showing the location of the Banc d'Arguin National Park (box).

The Banc d'Arguin National Park was sampled as part of the AMPHORE project "Marine Protected Areas: biodiversity conservation tools and sustainable management of fishery resources" (*"Les Aires Marines Protégées: outil de conservation de la biodiversité et de gestion durable des ressources halieutiques*") funded from 2008 to 2011 by the French National Research Agency (http://www.agence-nationale-recherche.fr/?Projet=ANR-07-BDIV-0009). A purse seine (250 m long, 18 m deep with a 14 mm mesh size) was used to sample fish assemblages by a team of IRD scientists, in cooperation with the Mauritanian Institute of Oceanographic Research and Fisheries (IMROP). Thirty four sites were defined inside and outside the MPA. Some had to be cancelled because they were not accessible by boat. Two surveys were conducted in 2008, in the dry season (7-14 May) and the wet season (8-13 October). A third survey began on 27 April 2010, but had to stop after the first four hauls due to technical problems, before starting again from 22 -28 May 2010. The wet season survey could not be carried out in 2010 (Sadio 2015).

The three surveys performed in the Banc d'Arguin National Park recorded 530 fish occurrences, corresponding to 41 families and 84 taxa, almost all identified at the species level (Table 12). The fish assemblages were dominated by three families: Clupeidae (43.5%), Sparidae (28.2%) and Carangidae (19.5%). Clupeidae were mainly represented by *Sardinella maderensis* (26.7%), *Sardinella aurita* (12.2%) and *Ethmalosa fimbriata* (4.6%), Sparidae by *Diplodus bellottii* (26.3%) and Carangidae by *Chloroscombrus chrysurus* (18.8%). The Monacanthidae *Stephanolepis hispidus* was also frequently recorded (2.5% of the occurrences).

During these samplings, 44 occurrences of 12 taxa other than fish were recorded. They were either identified at the species level (66%) or the genus level (34%). The most frequent taxa belonged to the genera *Murex* and *Sepia* and to the species *Penaeus notialis*.

## Table 12.

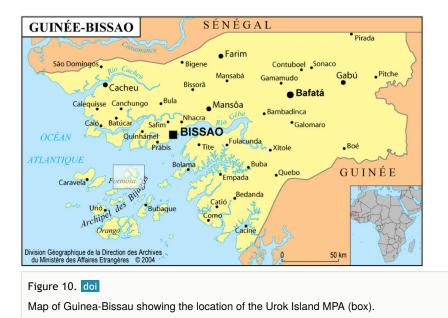
List of the 20 main fish taxa identified in the Banc d'Arguin National Park, with their total abundance (number of individuals) and their proportion (%). These taxa represent 98.4% of the total number of fish caught.

Order	Family	Species	Nt	Proportion
Clupeiformes	Clupeidae	Sardinella maderensis (Lowe, 1838)	4,867	26.72
Perciformes	Sparidae	Diplodus bellottii (Steindachner, 1882)	4,788	26.29
Perciformes	Carangidae	Chloroscombrus chrysurus (Linnaeus, 1766)	3,419	18.77
Clupeiformes	Clupeidae	Sardinella aurita Valenciennes, 1847	2,220	12.19
Clupeiformes	Clupeidae	Ethmalosa fimbriata (Bowdich, 1825)	838	4.60
Tetraodontiformes	Monacanthidae	Stephanolepis hispidus (Linnaeus, 1766)	457	2.51
Siluriformes	Ariidae	Carlarius parkii (Günther, 1864)	246	1.35
Perciformes	Haemulidae	Pomadasys incisus (Bowdich, 1825)	243	1.33
Perciformes	Polynemidae	Galeoides decadactylus (Bloch, 1795)	157	0.86
Perciformes	Sparidae	Diplodus sargus (Linnaeus, 1758)	109	0.60
Perciformes	Sparidae	Pagrus caeruleostictus (Valenciennes, 1830)	103	0.57
Tetraodontiformes	Tetraodontidae	Sphoeroides spengleri (Bloch, 1785)	93	0.51
Siluriformes	Ariidae	Carlarius heudelotii (Valenciennes, 1840)	73	0.40
Perciformes	Carangidae	Caranx rhonchus Geoffroy Saint-Hilaire, 1817	73	0.40
Perciformes	Sparidae	Spondyliosoma cantharus (Linnaeus, 1758)	62	0.34
Perciformes	Sparidae	Pagellus bellottii Steindachner, 1882	55	0.30
Perciformes	Carangidae	Trachurus trecae Cadenat, 1950	34	0.19
Perciformes	Haemulidae	Plectorhinchus mediterraneus (Guichenot, 1850)	32	0.18
Perciformes	Haemulidae	Pomadasys rogerii (Cuvier, 1830)	27	0.15
Perciformes	Mullidae	Pseudupeneus prayensis (Cuvier, 1829)	23	0.13

## Urok Islands MPA (Guinea-Bissau)

Sample collectors: Jean-Marc Ecoutin and Oumar Sadio.

The Urok Islands complex is located in the coastal area of Guinea-Bissau, in the northern part of the Bijagos Archipelago biosphere reserve (Fig. 10). The Marine Protected Area of the Urok Islands was created in 2005, after agreement was reached between the resident populations, the NGO Tiniguena and the administrative authorities of Guinea-Bissau.



The Urok Islands MPA covers 545 km<sup>2</sup>, 398 km<sup>2</sup> of which is in the maritime zone. It is located between 11.4° and 11.6° North and 15.9° and 16.1° West. The MPA is broken down into three zones, where fishing is authorised at different levels. The aim of zoning was to allow the central zone, where the fishing restrictions are the strictest, to have both attraction and spillover effects. This study was part of the CEPIA project of the Sub-Regional Fisheries Commission (Commission Sous-Régionale des Pêches - CSRP) entitled "Building together a fisheries management integrating MPA" ("Construire Ensemble une gestion des Pêches Integrant les AMP"), funded by the French Development Agency (AFD) and coordinated by the International Union for Conservation of Nature (IUCN). The sampling protocol was designed and implemented by a team of IRD scientists (Sadio 2015). The surveys were conducted in cooperation with the Instituto Nacional de Pesquisa Agraria (INPA) and the NGO Tiniguena, using both bottom and surface gillnets. Each set of gillnets was made up of six panels with different mesh sizes (14, 25, 36, 50, 60 and 80 mm). Each panel was 25 m long and 2 m deep. The gillnets were set up at high tide, with a fishing depth of at least 7 m. The surveys were carried out in November 2011 and 2012 at the end of the rainy season and in May 2013, at the end of the dry season (Sadio 2015).

The three surveys performed in the Urok Islands MPA recorded 403 fish occurrences, corresponding to 30 families and 47 taxa, all identified at the species level (Table 13). Fish assemblages were dominated by the Ariidae family, with *Carlarius latiscutatus* accounting for 29.9% and *Carlarius parkii* for 9.9%. The Pristigasteridae *Ilisha africana* and the Haemulidae *Pomadasys perotaei* each represented 5.4% of the occurrences. The Carcharhinidae *Rhizoprionodon acutus* was also often observed (4.6% of the occurrences).

# Table 13.

List of the 20 main fish taxa identified in the Urok Island MPA, with their total abundance (number of individuals) and their proportion (%). These taxa represent 89.5% of the total number of fish caught.

Order	Family	Species	Nt	Proportion
Siluriformes	Ariidae	Carlarius latiscutatus (Günther, 1864)	221	29.86
Siluriformes	Ariidae	Carlarius parkii (Günther, 1864)	73	9.86
Clupeiformes	Pristigasteridae	Ilisha africana (Bloch, 1795)	40	5.41
Perciformes	Haemulidae	Pomadasys perotaei (Cuvier, 1830)	40	5.41
Carcharhiniformes	Carcharhinidae	Rhizoprionodon acutus (Rüppell, 1837)	34	4.59
Perciformes	Ephippidae	Chaetodipterus lippei Steindachner, 1895	29	3.92
Perciformes	Gerreidae	Eucinostomus melanopterus (Bleeker, 1863)	24	3.24
Perciformes	Carangidae	Caranx hippos (Linnaeus, 1766)	22	2.97
Pleuronectiformes	Psettodidae	Psettodes belcheri Bennett, 1831	22	2.97
Clupeiformes	Clupeidae	Ethmalosa fimbriata (Bowdich, 1825)	21	2.84
Perciformes	Gerreidae	Gerres nigri Günther, 1859	21	2.84
Perciformes	Sciaenidae	Pseudotolithus senegallus (Cuvier, 1830)	20	2.70
Mugiliformes	Mugilidae	Mugil curema Valenciennes, 1836	19	2.57
Perciformes	Polynemidae	Galeoides decadactylus (Bloch, 1795)	16	2.16
Mugiliformes	Mugilidae	Neochelon falcipinnis (Valenciennes, 1836)	14	1.89
Mugiliformes	Mugilidae	Mugil bananensis (Pellegrin, 1927)	11	1.49
Clupeiformes	Clupeidae	Sardinella maderensis (Lowe, 1838)	10	1.35
Pleuronectiformes	Cynoglossidae	Cynoglossus senegalensis (Kaup, 1858)	9	1.22
Albuliformes	Albulidae	Albula vulpes (Linnaeus, 1758)	8	1.08
Perciformes	Drepaneidae	Drepane africana Osório, 1892	8	1.08

During these samplings, only seven occurrences of taxa other than fish were recorded.

# Acknowledgements

The authors wish to thank everyone directly or indirectly involved in surveys, species identification and data collection, especially the fishermen and the crew of the research vessels. Without their help, these data could not have been collected.

# References

- Albaret JJ, Desfossez P (1988) Biologie et écologie des Gerreidae (Pisces, teleostei) en lagune Ebrié (Côte d'Ivoire). Revue d'Hydrobiologie Tropicale 21 (1): 71-88. [In French]. URL: <u>http://horizon.documentation.ird.fr/exl-doc/pleins\_textes/cahiers/hydrob-trop/26186.pdf</u>
- Albaret JJ, Ecoutin JM (1990) Influence des saisons et des variations climatiques sur les peuplements de poissons d'une lagune tropicale en Afrique de l'Ouest. Acta Oecologica 11 (4): 557-583. URL: <u>http://www.documentation.ird.fr/hor/fdi:010007889</u>
- Albaret JJ (1994) Les poissons: biologie et peuplements. In: Durand JR, Dufour P, Guiral D, Zabi SG (Eds) Environnement et Ressources Aquatiques de Côte d'Ivoire. Tome 2. Les Milieux Lagunaires. Orstom, Paris, 40 pp. URL: <u>http://www.documentation.ird.fr/hor/fdi:40693</u> [ISBN 2-7099-1136-1].
- Albaret JJ (2003) 52. Mugilidae . In: Paugy D, Lévêque C, Teugels GG (Eds) The fresh and brackish water fishes of West Africa. Volume II. IRD, MNHN, MRAC, Paris, Tervuren, 11 pp. [ISBN 978-2-8565-3561-5].
- Albaret JJ, Simier M, Darboe FS, Ecoutin JM, Raffray J, Tito de Morais L (2004) Fish diversity and distribution in the Gambia Estuary, West Africa, in relation to environmental variables. Aquatic Living Resources 17 (1): 35-46. <u>https://doi.org/10.1051/alr:2004001</u>
- Albaret JJ (2017) Fish communities in estuaries and lagoons. In: Paugy D, Lévêque C, Otero O (Eds) The inland water fishes of Africa : diversity, ecology and human use. IRD, MRAC, Marseille, Tervuren, 34 pp. [ISBN 978-2-7099-2400-9].
- Baran E (1995) Dynamique spatio-temporelle des peuplements de poissons estuariens en Guinée: relation avec le milieu abiotique. Thèse de Doctorat en Océanologie biologique, Université de Bretagne Occidentale, Brest. Thèses et Documents Microfichés, vol. 142. Orstom, Paris, 244 pp. URL: <u>http://horizon.documentation.ird.fr/</u> <u>exl-doc/pleins textes/pleins textes 6/TDM/42826.pdf</u> [ISBN 2-7099-1284-8].
- Coll C, Tito de Morais L, Laë R, Lebourges-Dhaussy A, Simier M, Guillard J, Josse E, Ecoutin JM, Albaret JJ, Raffray J, Kantoussan J (2007) Use and limits of three methods for assessing fish size spectra and fish abundance in two tropical man-made lakes. Fisheries Research 83: 306-318. <u>https://doi.org/10.1016/j.fishres.2006.10.005</u>
- Deme-Gningue I, Diouf PS, Albaret JJ (1994) Le Rio Buba: environnement aquatique et peuplement de poissons. Rapport CRODT/ORSTOM/UICN/Ministère des pêches de Guinée-Bissau, 41+15 pp. URL: <u>http://horizon.documentation.ird.fr/exl-doc/</u> pleins\_textes/divers17-09/010070591.pdf
- Diouf PS, Deme-Gningue I, Albaret JJ (1994) L'archipel des Bijagos: environnement aquatique et peuplement de poissons. Rapport CRODT/ORSTOM/CECI/Ministère des pêches de Guinée-Bissau, 62+25 pp. URL: <u>http://horizon.documentation.ird.fr/exI-doc/</u> pleins textes/divers17-09/010070592.pdf
- Diouf PS (1996) Les peuplements de poissons des milieux estuariens de l'Afrique de l'ouest: l'exemple de l'estuaire hypersalin du Sine-Saloum. Thèse de Doctorat en Biologie des Populations et Ecologie, Université Montpellier II, Montpellier. Thèses et documents Microfichés, vol. 156. Orstom, Paris, 177 pp. URL: <u>http:// horizon.documentation.ird.fr/exl-doc/pleins textes/pleins textes 7/ TDM\_7/010008130.pdf</u>

- Durand JR, Chantraine JM (1982) L'environnement climatique des lagunes ivoiriennes. Revue d'Hydrobiologie Tropicale 15: 85-113. URL: <u>http://horizon.documentation.ird.fr/</u> <u>exl-doc/pleins\_textes/cahiers/hydrob-trop/02122.pdf</u>
- Durand JR, Dufour P, Guiral D, Zabi SG (Eds) (1994) Environnement et Ressources Aquatiques de Côte d'Ivoire. Tome 2. Les Milieux Lagunaires. Orstom, Paris, 547 pp. URL: <u>http://horizon.documentation.ird.fr/exl-doc/pleins\_textes/pleins\_textes\_7/ divers2/40682.pdf</u> [ISBN 2-7099-1136-1]
- Ecoutin JM, Richard E, Simier M, Albaret JJ (2005) Spatial versus temporal patterns in fish assemblages of a tropical estuarine coastal lake: The Ebrié Lagoon (Ivory Coast). Estuarine, Coastal and Shelf Science 64 (4): 623-635. <u>https://doi.org/10.1016/j.ecss.2005.04.002</u>
- Ecoutin JM, Simier M, Tito de Morais L (2007) Les données de biologie, d'écologie et d'halieutique des peuplements et populations de poissons d'Afrique de l'Ouest. Concepts de bases de données: 1980-2007. Présentation SPIRALES. IRD, 18 pp.
- Ecoutin JM, Simier M, Albaret JJ, Laë R, Tito de Morais L (2010) Changes over a decade in fish assemblages exposed to both environmental and fishing constraints in the Sine Saloum estuary (Senegal). Estuarine, Coastal and Shelf Science 87 (2): 284-292. <u>https://doi.org/10.1016/j.ecss.2010.01.009</u>
- Ecoutin JM, Béhagle N, Brochier T, Guillard J, Laë R, Lebourges-Dhaussy A, Le Loc'h F, Raffray J, Sadio O, Simier M, Sow I, Tito de Morais L (2013) L'aire marine protégée communautaire de Bamboung (Sine Saloum): Synthèse 2003-2011. IRD, Dakar, 157 pp. URL: <a href="http://www.documentation.ird.fr/hor/fdi:010060105">http://www.documentation.ird.fr/hor/fdi:010060105</a>
- Ecoutin JM, Simier M, Albaret JJ, Laë R, Raffray J, Sadio O, Tito de Morais L (2014) Ecological field experiment of short-term effects of fishing ban on fish assemblages in a tropical estuarine MPA. Ocean & Coastal Management 100: 74-85. <u>https://</u> doi.org/10.1016/j.ocecoaman.2014.08.009
- Fricke R, Eschmeyer WN, van der Laan R (2018) Catalog of Fishes: Genera, Species, References. <u>http://researcharchive.calacademy.org/research/ichthyology/catalog/</u> <u>fishcatmain.asp</u>. Accessed on: 2019-1-09.
- Kantoussan J (2007) Impacts de la pression de pêche sur l'organisation des peuplements de poissons: application aux retenues artificielles de Sélingué et de Manantali, Mali, Afrique de l'Ouest. Thèse d'université. Agrocampus, Rennes, 195 pp. URL: <u>http://halieutique.agrocampus-ouest.fr/pdf/807.pdf</u>
- Laë R, Ecoutin JM, Lebourges-Dhaussy A, Tito de Morais L (2006) Module Halieutique du FSP «Grands lacs maliens». Rapport de mi-parcours. IRD, Dakar, 35 pp. URL: <u>http://horizon.documentation.ird.fr/exl-doc/pleins\_textes/divers17-12/010071139.pdf</u>
- Ndiaye E, Ecoutin JM, Simier M (2003a) Pechart 2003, Logiciel de gestion de base de données des pêches artisanales en Afrique de l'Ouest, Manuel Utilisateur. IRD, Daka, 71 pp.
- Ndiaye E, Simier M, Ecoutin JM (2003b) Pechexp 2003, Pêches expérimentales en Afrique de l'Ouest, Manuel Utilisateur. IRD, Dakar, 18 pp.
- Polidoro B, Ralph G, Strongin K, Harvey M, Carpenter K, Adeofe TA, Arnold R, Bannerman P, Bibang Bi Nguema JN, Buchanan J, Camara KM, Camara YH, Cissoko K, Collette B, Comeros-Raynal MT, De Bruyne G, Diouf M, Djiman R, Ducrocq M, Gon O, Harold A, Harwell H, Hilton-Taylor C, Hines A, Hulley PA, Iwamoto T, Knudsen S, Lewembe JDD, Linardich C, Lindeman K, Mbye EM, Mikolo JE, Monteiro V, Mougoussi JB, Munroe T, Mve Beh JH, Nunoo FE, Pollock C, Poss S, Quartey R, Russell B, Sagna

A, Sayer C, Sidibe A, Smith-Vaniz W, Stump E, Sylla M, Tito De Morais L, Vié JC, Williams A (2016) Red List of Marine Bony Fishes of the Eastern Central Atlantic. IUCN Species Survival Commission, Gland, 80 pp. [ISBN 978-2-8317-1795-1] <u>https://</u> doi.org/10.2305/iucn.ch.2016.04.en

- Polidoro B, Ralph G, Strongin K, Harvey M, Carpenter K, Arnold R, Buchanan J, Abdallahi Camara KM, Collette B, Comeros-Raynal M, Bruyne GD, Gon O, Harold A, Harwell H, Hulley P, Iwamoto T, Knudsen S, Dieu Lewembe Jd, Linardich C, Lindeman K, Monteiro V, Munroe T, Nunoo FE, Pollock C, Poss S, Russell B, Sayer C, Sidibe A, Smith-Vaniz W, Stump E, Sylla M, Tito de Morais L, Vié J, Williams A (2017) The status of marine biodiversity in the Eastern Central Atlantic (West and Central Africa). Aquatic Conservation: Marine and Freshwater Ecosystems 27 (5): 1021-1034. <u>https:// doi.org/10.1002/aqc.2744</u>
- Sadio O (2015) Efficacité des Aires Marines Protégées comme outil de restauration des ressources marines et de gestion des stocks halieutiques: l'expérience ouest africaine. Thèse de doctorat en Ecologie Halieutique. Université de Bretagne Occidentale, Brest, 257 pp. URL: <u>http://horizon.documentation.ird.fr/exl-doc/pleins\_textes/</u> <u>divers17-02/010068993.pdf</u>
- Sadio O, Simier M, Ecoutin JM, Raffray J, Laë R, Tito de Morais L (2015) Effect of a marine protected area on tropical estuarine fish assemblages: Comparison between protected and unprotected sites in Senegal. Ocean & Coastal Management 116: 257-269. <u>https://doi.org/10.1016/j.ocecoaman.2015.08.004</u>
- Simier M, Blanc L, Aliaume C, Diouf PS, Albaret JJ (2004) Spatial and temporal structure of fish assemblages in an "inverse estuary", the Sine Saloum system (Senegal). Estuarine, Coastal and Shelf Science 59 (1): 69-86. <u>https://doi.org/10.1016/j.ecss.2003.08.002</u>
- Simier M, Laurent C, Ecoutin JM, Albaret JJ (2006) The Gambia River estuary: A reference point for estuarine fish assemblages studies in West Africa. Estuarine, Coastal and Shelf Science 69: 615-628. <u>https://doi.org/10.1016/j.ecss.2006.05.028</u>
- Vidy G (2000) Estuarine and mangrove systems and the nursery concept: which is which? The case of the Sine Saloum system (Senegal). Wetlands Ecology and Management 8 (1): 37-51. <u>https://doi.org/10.1023/a:1008402905530</u>
- Vidy G, Darboe FS, Mbye EM (2004) Juvenile fish assemblages in the creeks of the Gambia Estuary. Aquatic Living Resources 17 (1): 56-64. <u>https://doi.org/10.1051/</u> <u>alr:2004008</u>
- WoRMS Editorial Board (2019) World Register of Marine Species. doi: 10.14284/17. <u>http://www.marinespecies.org</u>. Accessed on: 2019-1-09.