Sr-Nd Isotope Compositions of Cenozoic Granitoids along a Traverse of the Central Peruvian Andes

PIERRE SOLER

to no

ORSTOM, UR 1H, TOA, 213 rue Lafayette, 75010, Paris, France

and

NELLY ROTACH-TOULHOAT

CEA, SEAIN, C.E.N. de Saclay, 91191 GIF/Yvette Cedex, France

Sr-Nd isotopic compositions of late Eocene to Pliocene intrusive rocks from a traverse (≈11° lat. S) of the central Peruvian Andes are presented. The data set suggests that the calc-alkaline magmatism is mainly the end-product of the evolution at deep crustal levels of magmas derived from a slightly depleted, but not MORB-type, subcontinental mantle, which have assimilated crustal material and have mixed with new batches of primary magma. Assimilation of crustal material increased eastwards and with time. The evolution of Sr-Nd isotope compositions in time and space along the traverse reflect both the lateral heterogeneities in the subcontinental mantle, the lower crust composition, and the progressive tectonic thickening of the crust during the Cenozoic. No granulitic basement akin to the early Proterozoic south Peruvian Arequipa massif has participated in the genesis of the central Peruvian calc-alkaline and alkaline magmas.

KEY WORDS Andes Calc-alkaline magmatism Cenozoic Crustal assimilation Isotopic geochemistry Subduction

1. INTRODUCTION

Central Peru is characterized by a major Neogene uplift followed by subsequent erosion of the Andean mountain belt and the absence of active or recent volcanism. It is an especially favourable area for the study of Cenozoic intrusive magmatism across the Andes. To better constrain the petrological models for the genesis of the calc-alkaline and alkaline magmatism, Sr–Nd isotope compositions of nearly twenty late Eocene to Pliocene plutons, stocks, and dykes from the Huacho–Oxampampa traverse ($\approx 11^{\circ}$ lat. S) across the central Peruvian Andes have been determined (Figure 1). We present here the isotopic data and the most important conclusions and hypotheses that it permits us to draw. A more complete discussion including petrographical, geochemical, and Pb-isotope data will be presented elsewhere.

2. GEOLOGICAL SETTING

The study area may be divided into four belts parallel to the Andean range and the Peru-Chile trench (Figure 1):

1. The coastal region and the lower Pacific slope of the Western Cordillera which comprises: (1) The dominantly volcanic, Albian to early Cenomanian Casma Group (Atherton et al. 1983, 1985a; Atherton and Webb 1989), which is regarded as the tholeiitic and calc-alkaline volcanic fill of a marginal basin of aborted type (i.e. without true oceanic crust but with drastically thinned continental crust). The basement of the Casma Group does not crop out in the study area, but southwards, near Lima, it is made up of early Cretaceous volcanics (Puente Piedra Fm.—Atherton et al. 1985a) and Neo-

0072-1050/90/040351-08\$05.00 © 1990 by John Wiley & Sons, Ltd.

1 7 JUIL 1995 N° : 4 1857 CAL

Cote : R

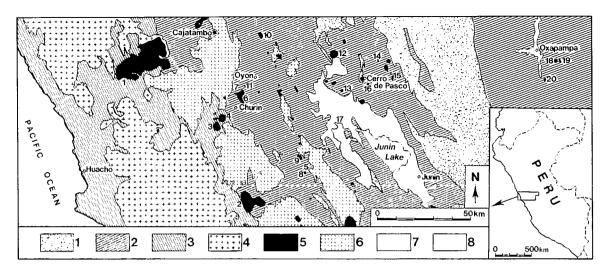


Figure 1. Schematic geological map of the study area (after Mégard 1978, Cobbing et al. 1981, and Soler, unpublished mapping) including the localities of new Sr. Nd isotope data (corresponding names and rock-types are given in the table)
 1—Precambrian to late Palaeozoic: 2—Late Perman to late Cretaceous sedimentary series; 3—Albian and early Cenomanian Casma volcanic group, 4—Coastal Batholith: 5—Eastern Stocks (late Eocene to Pliocene): 6—Caliputy volcanics (Eocene to Miocene). 7—Phocene Bosque de Piedra ignimbrites; 8—Quaternary deposits (Junin basin)

comian-Aptian siliciclastic and carbonated platform sedimentary series (Mégard 1978). (2) The calcalkaline Coastal Batholith (Pitcher *et al.* 1985 and references therein) which was emplaced mostly within the Casma volcanics during mid-Albian to earliest Palaeocene times (Cobbing *et al.* 1981; Beckinsale *et al.* 1985; Mukasa 1986).

- 2. The Western Cordillera and the High Plateaus which are made up of folded and thrusted siliciclastic and carbonated platform sedimentary series of late Triassic to late Cretaceous age, late Cretaceous-Cenozoic continental detritics, and early Eocene to Pliocene calc-alkaline volcanics (Calipuy Group and Pliocene ignimbrites—Cobbing et al. 1981: Atherton et al. 1985b).
- 3. The eastern and highest part of the Eastern Cordillera which comprises late Proterozoic and early Palaeozoic metamorphic and magmatic rocks, late Palaeozoic to mid-Triassic non-metamorphic epicontinental and continental sedimentary and volcanic rocks, and late Permian—early Triassic granitoids (see Mégard 1978; Dalmayrac *et al.* 1980, and Soler and Bonhomme, 1987, and references therein). No early Proterozoic granulitic basement akin to the Arequipa massif of coastal Southern Peru (Cobbing *et al.* 1977; Dalmayrac *et al.* 1977) is known in the eastern Cordillera of Central Peru (Dalmayrac *et al.* 1980). The Proterozoic Palaeozoic basement, which locally crops out within the high Plateaus (e.g. Mégard, 1978), is inferred to underlie the whole Andean belt from the trench to the Brazilian shield.
- 4. The Amazonian slope of the Eastern Cordillera and the sub-Andean lowlands, made up of Phanerozoic epicontinental and continental sedimentary series deposited in lateral continuity with the series cropping out in the Western Cordillera and the High Plateaus at least until mid-Oligocene times.

Andean mountain building is the result of compressional tectonic episodes initiated during Albian times and whose effects migrated discontinuously eastwards with time (e.g. Mégard 1984, 1987; Sébrier *et al.* 1988; Sébrier and Soler 1990). At present the crustal thickness reaches 55–60 km below the highest part of the Western Cordillera decreasing both eastwards and westwards (James 1971).

Following the Eocene episodes of compressional deformation (Incaic event—Mégard 1984, 1987), the magmatic arc, represented by the Coastal Batholith, broadened (Cobbing et al. 1981; Soler 1987; Soler and Bonhomme 1988) and a great number of late Eocene to Pliocene mid- to high-K cale-alkaline magmatic rocks (the Eastern Stocks' of Cobbing et al. 1981) were emplaced in the eastern part of the Casma group and up to the eastern edge of the high Plateaus, and sporadically within the western part of the

Eastern Cordillera. Orogenic alkaline magmatic rocks were mainly emplaced during Miocene times along the Amazonian slope of the Eastern Cordillera (Soler 1989; Soler and Bonhomme 1990). Magmatic activity ceased in Central Peru during Pliocene times (3–4 Ma—Soler and Bonhomme 1988), which may relate to the beginning of shallow subduction of the buoyant Nazca ridge.

The tectonic and magmatic features of this region are considered to reflect the interaction between the subducting oceanic Farallon plate until late Oligocene time, the Nazca plate thereafter with the western margin of the South American continent (Mégard 1987; Soler and Bonhomme 1990; Sébrier and Soler 1990) since at least earliest Cretaceous times (Dalmayrac *et al.* 1980; Jaillard *et al.* 1990).

2. Sr- AND Nd-ISOTOPIC DATA

2a. Analytical methods and data

Spiking and dissolution of the samples, Rb, Sr, and LREE separations were performed on carefully washed, finely crushed whole-rocks following the procedures described by Turpin *et al.* (1988). Sr- and Nd-isotopic analyses were performed at the CEA (C.E.N. de Saclay) on a VG Micromass 54–38 simple collector, double focusing mass spectrometer in fully automatic mode. The data set is given in Table 1. The whole data set is available on request from the senior author.

Table 1. Sr-Nd isotope data

		Rock type†	Age (Ma)	nbr. of samples	87Sr/86Sr (initial)		143Nd/144Nd (initial)	
Intrusion	No.*				min.	max.	max.	min.
A—WESTERN CORDII	LERA				-			
Pativilca	1	Gr	37	4	0.70399	0.70418	0.512684	0.512662
Pativilca (1)	-	_	_	11	0.70413	0.70443	_	_
Acos	2	Gr	37	4	0.70400	0.70479	0.512650	0.512553
Paccho Tingo	3	To-Gd	31	4	0.70420	0.70443	0.512620	0.512552
West Churin	4	To-Gd	31	4	0.70426	0.70453	0.512613	0.512582
Chungar (dike)	5	And	40	1	0.70541		0.512717	
East Churin	6	To-Gd	14	8	0.70486	0.70520	0.512605	0.512466
Mallay	7	Gd	14	1	0.70559		0.512572	
Chungar	8	Gr	13.4	2	0.70500	0.70501	0.512630	0.512521
Chalhuacocha	9	Gd	11	1	0.70503		0.512602	
Raura	10	To-Gd	10	3	0.70501	0.70527	0.512637	0.512588
Cordillera Blanca (1)	_	Gd-Gr	10	13	0.70487	0.70540	_	_
Rupay	11	G	3	1	0.70690		0.512395	
B—HIGH PLATEAUS A	AND EA	ASTERN C	CORDIL	LERA				
Huancayan	12	Gd	37	1	0·70465		0.512720	
Racco	13	Di	37	1	0.70425		0.512692	
Atacocha-Mariac	14-15	Di-Gd	31.4	3	0.70639	0.70651	0.512408	0.512390
Sacsacancha (2)		Gb-Gd	36	1	0.70422		0.512752	
Yanamate	16	Gr	15	1	0.70566		0.512481	
Bosque de Piedra	17	Rh-Ign.	5	2 3	0.70623	0.70626	0.512473	0.512445
Oxapampa area	18-20	Sy	13-21	3	0.70387	0.70403	0.512749	0.512519

^{*}The numbers refer to the localities on Figure 1.

ratios and less than 0.00002 for Nd-isotopic ratios.

[†] Rock types: Gb — Gabbro, Di — Diorite, And. — Andesite, To — Tonalite, Gd — Granodiorite, Gr — Granite, Rh-Ign — Rhyolitic ignimbrites, Sy — Syenite.

⁽¹⁾ Data of Beckinsale et al. (1985) assuming ages of 37 Ma for the Pativilca pluton, and of 10 Ma for the Cordillera Blanca batholith, located to the North of the studied traverse.

⁽²⁾ The Sacsacancha batholith (high-K gabbro to quartz-monzonite) is located to the South of the studied traverse in the western part of the Eastern Cordillera (Mégard 1978). It provided a K-Ar age of 36 Ma (Soler and Bonhomme 1989). Normalizing ratios: $^{86}\text{Sr}/^{88}\text{Sr} = 0.1194$ and $^{146}\text{Nd}/^{144}\text{Nd} = 0.7219$. Typical 2σ errors are less than 0.00005 for Sr-isotopic

The Oligocene calc-alkaline rocks (Pativilca pluton, Acos. West Churin, and Paccho Tingo stocks) intruding the Casma volcanics and/or the Coastal Batholith constitute a homogeneous group (the 'Coast group') characterized by low initial 87 Sr. 86 Sr ratios (Sr₁ = 0·7040–0·7045) and high initial 143 Nd– 144 Nd ratios (Nd_i = 0·51255–0·51268) close to Bulk Earth Sr–Nd isotope ratios. The Sr-isotopic ratios of this group are in the same range as those of most of the granitoids of the Lima segment of the Coastal Batholith (Beckinsale *et al.* 1985). Eastwards, contemporaneous intrusions (Huancayan and Racco stocks) of the high part of the Western Cordillera and the western part of the High Plateaus, show similar Sr_i but higher Nd_i (0·51270–0·51275), whereas Oligocene high-K calc-alkaline intrusions (Milpo–Atacocha and Mariac–Quinua stocks) of the eastern part of the High Plateaus display much higher Sr_i (≈0·7065) and lower Nd (≈0·51240). Southeastwards, the Sacsacancha batholith displays Sr–Nd isotope ratios (Sr_i = 0·70422: \dot{N} d_i = 0·512752) close to those of the Racco and Huancayan stocks.

The Miocene calc-alkaline intrusives (East Churin pluton, Mallay, Raura, Chungar, and Chalhuacocha stocks) of the high part of the Western Cordillera have Sr₁ in the range 0·7049–0·7053, and Nd₁ in the range 0·51250–0·51264. The Sr isotope data of Beckinsale *et al.* (1985) for the Cordillera Blanca batholith fall within the same ranges. Eastwards, contemporaneous calc-alkaline intrusives (Yanamate stock) of the High Plateaus tend to have higher Sr₁ and lower Nd₁. Pliocene felsic calc-alkaline dikes (Rupay) and ignimbrites (Bosque de Piedra) of the high part of the Western Cordillera and the western part of the High Plateaus show higher Sr₁ (0·7062–0·7069) and lower Nd₁ (0·51240–0·51247).

The Miocene syenitic stocks of the Amazonian slope of the Eastern Cordillera (Oxapampa area) have Sr-Nd isotope ratios (between $Sr_t = 0.7039-Nd_i = 0.51275$ and $Sr_t = 0.7045-Nd_t = 0.51252$) near to those of the Oligocene 'Coast group'.

2b. Interpretation of the isotopic data

Whatever their petrochemical composition might be (diorite to granite), contemporaneous intrusions emplaced in similar country-rocks show very similar Sr-Nd isotopic compositions. When the data set is sufficient (e.g. Pativilea and East Churin plutons, Acos. Paceho Tingo, and West Churin stocks, Cordillera Blanca batholith), slight Sr-Nd isotopic heterogeneities are apparent for individual plutons and stocks, but no correlation is observed between the isotopic ratios and the degree of differentiation of the magmas. These heterogeneities are therefore primary, i.e. due to a heterogeneity of the source or to mixing of sources at deep crustal levels, rather than acquired through some AFC process (e.g. De Paolo 1981) during low-pressure differentiation (with plagioclase as a dominant fractionating phase). For the Oligocene Atacocha-Mariae stocks and the Pliocene intrusive (Rupay dike) and volcanic (Bosque de Piedra ignimbrites) rocks, for which the few analysed samples correspond to the same stage of differentiation, more data are necessary to definitely confirm this point.

In the Nd₁ vs. Sr₁ diagram (Figure 2) the Oligocene 'Coast group' define an elongated cluster and the Oligo-Mio-Pliocene intrusions of the high part of the Western Cordillera and the High Plateaus (the 'Cordillera group') as a whole define a broad hyperbolic correlation shifted to higher Sr₁ with respect to the former group. Within the latter group, a clear increase of Sr₁ and a decrease of Nd₁ with time is noticed for a single area, this being particularly clear for the highest part of the Western Cordillera and the western part of the High Plateaus (Figure 3). An evolution to higher Sr₁ and Nd₁ from West to East along the studied traverse is also observed for contemporaneous calc-alkaline intrusions, the intrusions of the Eastern Cordillera (Sacsacancha, Oxapampa area) displaying conversely rather low Sr₁ and high Nd₁ (Figures 2 and 3). The Sr–Nd isotope data for the Miocene alkaline stocks of the Oxapampa area define a conspicuous hyperbolic trend (Figure 2).

As stated previously, the differences observed between the different groups of intrusions and the evolutionary patterns of each group cannot convincingly be linked to low-pressure AFC processes and must be considered as primary and/or related to the early evolution at deep crustal levels. Obviously, whatever the nature of the observed correlations might be, the differences between the 'Coast group' and the 'Cordillera group' trends, which are roughly parallel in the Sr, versus Nd₁ diagram, require differences in the isotopic composition of the source regions below the coastal area and the cordillera respectively. In fact,

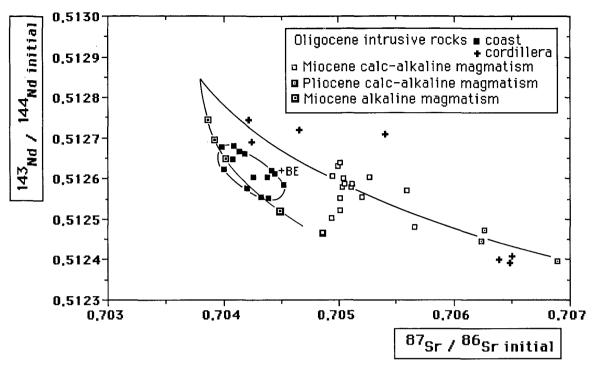


Figure 2. Diagram ⁸⁷Sr/⁸⁶Sr (initial) vs. ¹⁴³Nd/¹⁴⁴ND (initial). Within the Oligocene intrusions, those emplaced within the Casma group and/or the Coastal Batholith ('coast') and those emplaced eastwards in the Mesozoic and Cenozoic series of the Western Cordillera and the High Plateaus ('cordillera') have been distinguished. BE = Bulk Earth

the rather similar chemical compositions of both groups (Soler *et al.* in prep.) cannot be explained by any mixing or assimilation process from a single source. Conversely, the hyperbolic trends for the 'Cordillera group' and the Miocene syenites of the Oxapampa area may correspond to the evolution from a similar source. Both trends converge at about $Sr_i = 0.7038$; $Nd_i = 0.51284$. The different curves of these two hyperbolic correlations may reflect differences in composition of the primary magmas (i.e. higher Sr/Nd ratio in the alkaline magmas relative to the calc-alkaline magmas).

In both the coast and cordillera, the source region may correspond to a slightly depleted mantle modified by fluids extracted from the basalts and sediments of the subducted slab (e.g. Thorpe et al. 1984; Hildreth and Moorbath 1988; Rogers and Hawkesworth 1989). These mantle sources are not of MORB type but resemble rather a subcontinental mantle source (Soler and Rotach-Toulhoat 1990). The differences between the mantle sources beneath the coastal region and the cordillera is not convincingly linked to various degrees of participation of fluids (or melts) extracted from the subducted slab, since no major changes in slab dip and lithospheric age actually occurred between Oligocene and Miocene times (Soler and Bonhomme 1990). Furthermore the Oligocene magmatism beneath the Western Cordillera and the western part of the High Plateaus seems to be derived from a similar source as the Miocene and Pliocene magmatism of the same area. Thus the differences in mantle source between the 'Coast' and the 'Cordillera' may reflect differences acquired during the Albian to earliest Palaeocene, i.e. during the emplacement of the Casma volcanics and the Coastal Batholith.

Whether the evolution within each group corresponds to some crustal contamination process at deep crustal levels (e.g. Thorpe *et al.* 1984; Hildreth and Moorbath 1988) or to a change in mantle source (e.g. Rogers and Hawkesworth 1989) is not clear. A simple east—west evolution would be in favour of the progressive mobilization of old mantle lithosphere as magmatism migrates eastwards, as proposed by Rogers and Hawkesworth (1989) for the Central Chilean Andes. Along the studied traverse however (1) the main evolution appears to be the increase of Sr_i (and the correlative decrease in Nd_i) with time

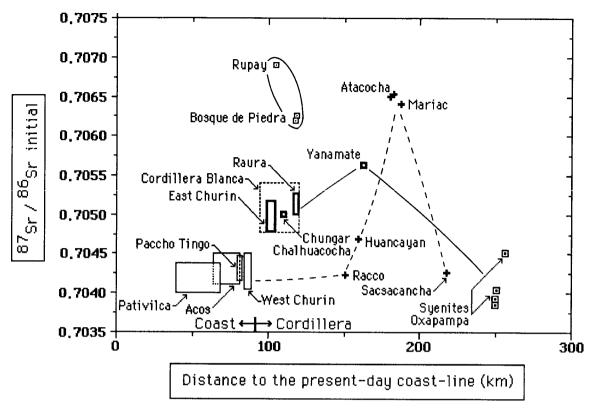


Figure 3. Diagram **Sr*6Sr* (initial) vs. Distance from the present coast-line for the whole data set (Cenozoic calc-alkaline and alkaline rocks of central Peru). Cenozoic tectonic shortening has not been taking into account, i.e. the distance quoted in the figure corresponds to the present-day position of the studied intrusions (Figure 1) and not with their actual position with respect to the coast-line (or the trench) when they emplaced. The dotted line ties the Oligocene stocks, the continuous line ties the Miocene stocks, and the upper group corresponds to the Pliocene dyke and ignimbrites

in a single area; (2) the highest Sr, and the lowest Nd, are observed above the thickest crust while the easternmost intrusions (Sacsacancha and Oxapampa area) do not have the more radiogenic Sr-isotopic compositions. Thus we favour the interpretation of the observed trends resulting from the evolution of mantle-derived magmas by assimilation of crustal material and mixing with new batches of mantle-derived magmas at deep crustal levels, cf. Hildreth and Moorbath (1988) for the Southern Volcanic Zone of the Andes. In the Western Cordillera, the importance of crustal assimilation appears to increase with time, which may reflect the progressive tectonic thickening of the continental crust during the Cenozoic.

The Sr-Nd isotope data clearly suggest that no granulitic basement akin to the early-Proterozoic Arequipa massif (Cobbing et al. 1977; Dalmayrac et al. 1977, 1980), characterized by very high Sr₁ and very low Nd₁ (e.g. Briqueu and Lancelot 1979; James 1981), participate in the genesis of the Cenozoic magmatism along the studied traverse. The crustal component appears to rather be late Proterozoic and/or Palaeozoic lower crust. As a whole, for the 'Coast group' the crustal participation appears to be less important than for the 'Cordillera group', conceivably because (1) the coastal lower crust is made up of a much greater proportion of mantle-derived material (Atherton and Webb 1989) than the continental crust underlying the cordilleran area and (2) the crust is thinner beneath the 'coast' than beneath the 'cordillera'.

3. SUMMARY AND CONCLUSIONS

For the Oligo-Mio-Pliocene magmatism of central Peru the Sr–Nd isotope data and unpublished geochemical and Pb isotope data (Soler *et al.* in preparation) allow us to propose a genetic model as follows:

- 1. The melting of a slightly depleted (but not MORB-like) subcontinental mantle source modified by fluids extracted from the basalts and sediments of the subducting oceanic slab; the mantle source region has similar Sr_i but lower Nd_i beneath the coastal region than beneath the cordillera. No change in the isotopic composition of the mantle source region occurred beneath the cordillera between Oligocene and Pliocene times;
- 2. The evolution of the magmas at deep crustal levels was through a complex process of fractional crystallization, assimilation of crustal material, and mixing with new batches of mantle-derived magmas. Crustal assimilation is less important in the coastal region, because of the more mantle-like isotopic compositions and thinner crust in this area than beneath the cordillera. Assimilation of crustal material occurred progressively during Miocene and Pliocene times and mainly below the Western Cordillera, which presumably reflects the Neogene tectonic thickening of the Andean crust.

No granulitic basement akin to the early Proterozoic Arequipa massif participates in the genesis of the Cenozoic magmatism of central Peru. The crustal component appears to be late Proterozoic and/or Palaeozoic rocks.

3. Assimilation of crustal material during the low-pressure differentiation of the magmas, if any, appears to be a very minor process along the studied traverse. It could partly explain some very radiogenic compositions of Pliocene felsic dykes and ignimbrites.

ACKNOWLEDGEMENTS

Field work was completed as part of the INGEMMET (Peru)—ORSTOM (France) and UNI (Peru)—ORSTOM (France) joint research programs. Isotopic analyses were performed at the CEA thanks to funds provided by ORSTOM (UR1H—TOA Dept.) and the CEA (DAMN). The participation of M. Aubertin and J. Ménès in the analytical work has been greatly appreciated. This is a modified version of a contribution presented during the Granite symposium held in Liverpool in January 1990.

REFERENCES

Atherton, M. P. Pitcher, W. S. and Warden, V. 1983. The Mesozoic marginal basis of Central Peru. Nature, 305, 303-306.

———, Sanderson, L. M., Warden, V. and McCourt, W. J. 1985b. The volcanic cover: chemical composition and the origin of the magmas of the Calipuy Group. *In:* Pitcher, W. S., Atherton, M. P., Cobbing, E. J. and Beckinsale, R. D. (Eds), *Magmatism at a plate edge: the Peruvian Andes*, Blackie, Glasgow, 273–284.

——, Warden, V. and Sanderson, L. M. 1985a. The Mesozoic marginal basin of Central Peru: a geochemical study of within-plate-edge volcanism. *In*: Pitcher, W. S., Atherton, M. P., Cobbing, E. J., and Beckinsale, R. D. (Eds), *Magmatism at a Plate Edge*:

The Peruvian Andes, Blackie, Glasgow, 47-58.

——, and Webb, S. 1989. Volcanic facies, structure, and geochemistry of the marginal basin rocks of central Peru. *Journal of South American Earth Sciences*, 2, 241–261.

Beckinsale, R. D., Sanchez F., A. W., Brook, M., Cobbing, E. J., Taylor, W. P. and Moore, N. D. 1985. Rb-Sr whole-rock isochron and K-Ar age determinations for the Coastal Batholith of Peru. *In*: Pitcher, W. S., Atherton, M. P., Cobbing, E. J. and Beckinsale, R. D. (Eds), *Magmatism at a Plate Edge: The Peruvian Andes*, Blackie, Glasgow, 177-202.
Briqueu, L. and Lancelot, J. R. 1979. Rb-Sr systematics and crustal contamination models for calc-alkaline igneous rocks. *Earth*

and Planetary Science Letters, 43, 385-396.

Cobbing, E. J., Ozard, J. M. and Snelling, N. J. 1977. Reconnaissance geochronology of the crystalline basement rocks of the Coastal Cordillera of Southern Peru. *Geological Society of America Bulletin*, 88, 241–246.

Coastal Cordillera of Southern Peru. Geological Society of America Bulletin, 88, 241–246.
———, Pitcher, W. S., Wilson, J. J., Baldock, J. W., Taylor, W. P., McCourt, W. and Snelling, N. J. 1981. The geology of the

- Western Cordillera of northern Peru. Overseas Memoir 5, Institute of Geological Sciences, London, Her Majesty's Stationery Office, 143 pp.
- Dalmayrac, B., Lancelot, J. R. and Leyreloup, A. 1977. Two billion-year granulites in the late Precambrian metamorphic basement along the Southern Peruvian coast. *Science*, 198, 49–50.
- ———, Laubacher, G. and Marocco, R. 1980. Caractères généraux de l'évolution géologique des Andes péruviennes. Travaux & Documents ORSTOM, 122, 501 pp.
- De Paolo, D. J. 1981. Trace element and isotopic effects of combined wall rock assimilation and fractional crystallization. Earth and Planetary Science Letters, 53, 189-202.
- Hildreth, W. and Moorbath, S. 1988. Crustal contributions to arc magmatism in the Andes of Central Chile. Contributions to Mineralogy and Petrology, 98, 455-489.
- Jaillard, E., Soler, P., Carlier, G. and Mourier, T. 1990. Geodynamic evolution of the Northern and Central Andes during early Mesozoic times: a Tethyan model. Journal of the Geological Society of London, in press.

- James, D. E., 1971. Andean crustal and upper mantle structure. Journal of Geophysical Research, 76, 3246-3271.
- ——, 1981. Role of subducted continental material in the genesis of cale-alkaline volcanics of the central Andes. In: Kulm. L. D., Dymond, J., Dasch, E. and Hussong, D.M. (Eds). Nazea Plate: Crustal Formation and Andean Convergence. Geological Society of America Memoir, 154, 769–790
- Mégard, F. 1978. Etude géologique des Andes du Peroj central. Mémoire ORSTOM. Paris, 310 pp.

- Mukasa, S. B. 1986. Zircon U-Pb ages of super-units in the Coastal Batholith, Peru-Implications for magmatic and tectoric processes. Geological Society of America Bulletin. 97, 241–254.
- Pitcher, W. S., Atherton, M. P., Cobbing, E. J. and Beckinsale, R. D. (Eds) 1985. Magmatism at a Plate Edge: The Peruvian Andes. Blackie, Glasgow, 328 pp.
- Rogers, G. and Hawkesworth, C. J., 1989. A geochemical traverse across the North Chilean Andes: evidence for crust generation from the mantle wedge. Earth and Planetary Science Letters, 91, 271–285.
- Sébrier, M., Lavenu, A., Fornari, M. and Soulas J. P. 1988. Tectonics and uplift in Central Andes (Peru. Bolivia and Northern Chile) from Eocene to present. Géodynamique, 3, 85-106.
- ——— and Soler, P. 1990. Tectonics and magmatism in the Peruvian Andes from late Oligocene time to the present. In: Harmon, R. S. and Rapela, C. W. (Eds), Andean Magmatism and its Tectonic Setting. Geological Society of America, Special Paper, in press.
- Soler, P. 1987. Sur l'existence d'un épisode de métamorphisme régional d'âge Miocène inférieur dans la Cordillere Occidentale des Andes du Perou central. Comptes Rendus de l'Academie des Sciences, Paris, 304. II. 911–916.
- 1989. Andeau alkaline magniatism in Central Peru. 28th International Geological Congress. Washington. Abstracts. 3, 150–151.
 and Bonhomme. M. G. 1987. Données radiochronologiques K.-Ar sur les granitoïdes de la Cordillere Orientale des Andes du Perou central. Implications tectoniques. Comptes Rendus de l'Académie des Sciences, Paris, 304, II, 841–846.
- —— and Bonhomme, M. G. 1988. New K. Ar ages determinations of intrusive rocks from Western Cordillera and High Plateaus of Central Peru. The identification of magnitude pulses and episodes of mineralization. *Journal of South American Earth Sciences*, 1, 169–177.
- —— and Bonhomme, M. G. 1990. Relation of magnitude activity to plate dynamics in central Peru from Late Cretaceous to present. In. Mahlburg Kay S. and Rapela, C. W. (Eds.), Phitomson from Antartica to Alaska, Geological Society of America, Special Paper, 241, in press.
- and Rotach-Toulhoat, N. 1990. Implications of time dependent evolution of Ph- and Sr-isotopic compositions of Cretaceous and Cenozoic granitoids from the coastal region and the lower Pacific slope of the Andes of central Peru. In: Mahlburg Kay S. and Rapela, C. W. (Eds.). Platonism from Intertica to Alaska. Geological Society of America. Special Paper, 241, in press.
- Thorpe, R. S., Francis, P. W. and O'Callaghan, L. 1984. Relative roles of source composition, fractional crystallization and crustal contamination in the petrogenesis of Andean volcanic rocks. *Philosophical Translations of the Royal Society of London*, A310, 675–692.
- Turpin, L., Velde, D. and Pinte, G. 1988. Geochemical comparisons between minettes and kersantites from western European Hercynian orogen; trace element and Pb-Sr-Nd isotope constraints on their origin. Earth and Planetary Science Letters, 87, 73-86.